

## AGENDA CITY OF CEDAR FALLS, IOWA PLANNING AND ZONING COMMISSION MEETING WEDNESDAY, JULY 13, 2022 5:30 PM AT CEDAR FALLS COMMUNITY CENTER, 528 MAIN STREET

## Call to Order and Roll Call

## Approval of Minutes

<u>1.</u> Planning and Zoning Commission Regular Meeting Minutes of June 22, 2022

## **Public Comments**

## **Old Business**

## **New Business**

- <u>HWY-1 District Site Plan Veridian Credit Union (SP22-007)</u> Location: 1000 Brandilynn Boulevard
   <u>Applicant:</u> Mark Koppedryer, Veridian Credit Union; Olsson, site consultant
   <u>Previous Discussion:</u> None
   <u>Recommendation:</u> Approval
   <u>P&Z Action:</u> Discuss and consider making a recommendation to City Council
- <u>Preliminary and Final Plats Western Home Communities 10th Addition (PP22-001 and FP22-002)</u>
   Location: Along Wild Rye Way between Prairie Parkway and Bluebell Road
   Applicant: Western Home Communities; Wayne Claassen Engineering
   Previous Discussion: None
   Recommendation: Introduction and Discussion
   P&Z Action: Discuss and continue to the next meeting

## **Commission Updates**

## Adjournment

## Reminders:

- \* July 27 and August 10 Planning & Zoning Commission Meetings
- \* July 18 and August 1 City Council Meetings

## Cedar Falls Planning and Zoning Commission Regular Meeting June 22, 2022 Cedar Falls, Iowa

## **MINUTES**

The Cedar Falls Planning and Zoning Commission met in regular session on June 22, 2022 at 5:30 p.m. at the Community Center. The following Commission members were present: Crisman, Hartley, Holst, Larson, Lynch, and Saul. Grybovych, Leeper and Moser were absent. Karen Howard, Community Services Manager and Thomas Weintraut, Planner III, were also present.

- 1.) Acting Chair Hartley noted the Minutes from the June 8, 2022 regular meeting are presented. Ms. Saul made a motion to approve the Minutes as presented. Ms. Lynch seconded the motion. The motion was approved unanimously with 6 ayes (Crisman, Hartley, Holst, Larson, Lynch and Saul), and 0 nays.
- 2.) The first item of business was a public hearing regarding a rezoning request for 2209 North Union Road. Acting Chair Hartley introduced the item and Mr. Weintraut provided background information. He stated that the request is to rezone approximately 9.94 acres of land located at 2209 North Union Road and displayed a rendering of the location and rezoning plat. The petitioner would like to rezone the area from R-1, Residential to A-1, Agriculture to allow for the addition of one residential structure.

Ms. Saul made a motion to approve the item. Ms. Crisman seconded the motion. The motion was approved unanimously with 6 ayes (Crisman, Hartley, Holst, Larson, Lynch and Saul), and 0 nays.

3.) As there were no further comments, Ms. Lynch made a motion to adjourn. Ms. Saul seconded the motion. The motion was approved unanimously with 6 ayes (Crisman, Hartley, Holst, Larson, Lynch and Saul), and 0 nays.

The meeting adjourned at 5:37 p.m.

Respectfully submitted,

Karen Howard

Community Services Manager

panne Goodrick

Joanne Goodrich Administrative Assistant

## DEPARTMENT OF COMMUNITY DEVELOPMENT



City of Cedar Falls 220 Clay Street Cedar Falls, Iowa 50613 Phone: 319-273-8600 Fax: 319-273-8610 www.cedarfalls.com

MEMORANDUM Planning & Community Services Division

TO: Planning and Zoning Commission

**FROM:** Jaydevsinh Atodaria (JD), City Planner I

Luke Andreasen, PE, Principal Engineer

- **DATE:** July 7, 2022
- SUBJECT: HWY-1 Site Plan for Veridian Credit Union
- REQUEST: HWY-1 Site plan approval for construction of a new Veridian Credit Union.(Case # SP22-007)
- PETITIONER: Veridian Credit Union, Owner; Olsson, Inc., Engineer; Primus Companies, Architect
- LOCATION: 1000 Brandilynn Boulevard

## **PROPOSAL**

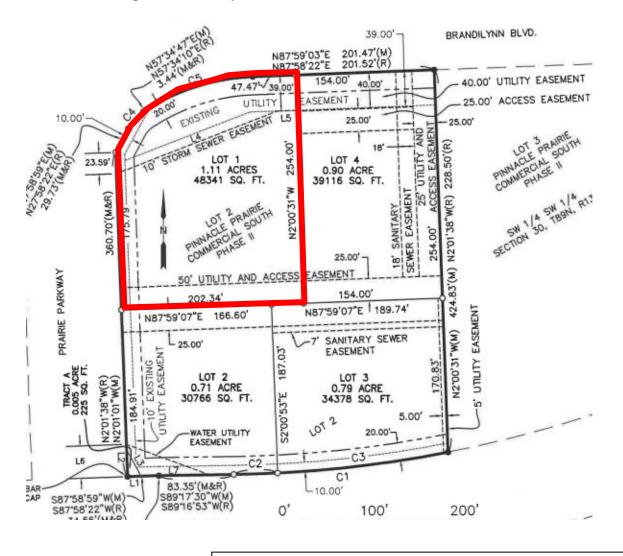
The applicant proposes to construct 3,666 square foot financial institution, Veridian Credit Union, on 1000 Brandilynn Boulevard. The proposal includes site work, landscaping, private access way, parking area, drive-thru area, signage, and a new building for the Veridian Credit Union. The proposed layout of the building sits on about 1.21 acres of land located on south-west corner of the round-about at Brandilynn Boulevard and Prairie Parkway. This project will include two access points from the shared private drive established with Pinnacle Prairie Commercial South-Phase V, a replat of Lot 2 Final Plat.



## BACKGROUND

The subject parcel (Lot 1) was created by Pinnacle Prairie Commercial South-Phase V, a replat of Lot 2 Final Plat to Cedar Falls, Iowa in 2021. The property is in the HWY-1, Highway Commercial Zoning District.

This proposal is to develop the Lot 1 (see highlighted red boundary in image below), of the subdivision to include a new Veridian Credit Union with a drive-through. The subdivision "Pinnacle Prairie Commercial South-Phase V, a replat of Lot 2 Final Plat (see image below) is comprised of four developable lots and includes L-shaped shared private drive connecting to Prairie Parkway on the west and to Brandilynn Blvd. to the north. As of today, Lot 2 has been built out with Unity Point Express Clinic and the rest of the three lots are undeveloped. All infrastructure necessary for development of this lot, has been installed, except for the public sidewalk along Brandilynn Boulevard, which will be extended as a part of this project to the private drive located along the eastern boundary of the subdivision, which will provide bicycle and pedestrian access to the new bank building from Brandilynn Blvd.



Pinnacle Prairie Commercial South-Phase V, a replat of Lot 2 Final Plat

## **ANALYSIS**

The proposed site plan development is in the HWY-1 Highway Commercial Zoning District. The HWY-1 District is intended to promote and facilitate comprehensively planned commercial developments located adjacent to major transportation corridors and interchanges. The purpose of these regulations is to encourage high standards of building architecture, and site planning which will foster commercial development that maximizes pedestrian convenience, comfort and pleasure. The ordinance requires a detailed site plan review before approval to ensure that the development site satisfies several basic aesthetic standards. Attention to details such as parking, open green space, landscaping, signage, building design, and other similar factors help to ensure orderly development in the entire area.

Following is a review of the zoning ordinance requirements for the proposed development:

- 1) <u>Use:</u> A financial institution serving traveling public or a regional customer base is a permitted use in the HWY-1 District. **Use is allowed.**
- 2) <u>Building Location and Access:</u> The proposed building will be placed close to the south-west intersection of Prairie Parkway and Brandilynn Blvd. and the drive-thru lane will be located east of the building. Proposed location of building is at least 70 feet setback from north, west and south property line. As per code, a 20-foot setback consisting of landscape material shall be established around the perimeter of the district. This 20-foot setback should be free of any structure or parking areas. The proposed site plan follows the required 20 feet setback along the south, west, and north property line by the provision of required landscaping.

The building will have two main public ingress/egress areas along the south and west wall of the building and will have a door on each façade to provide staff access. In addition, a 5-foot sidewalk will be added southward from the existing public sidewalk along Brandilynn Blvd. to the proposed building to provide pedestrian access.

There will be two vehicular access points from the shared private drive: one that crosses Lot 4 from the east and one access drive from the south. There will be no direct access of the building from Brandilynn Boulevard or Prairie Parkway. **Building setbacks and building and site access are satisfied.** 

- 3) <u>Parking:</u> The parking requirement for the new building is 14 parking stalls (1 stall per 300 square feet of gross floor area). The provided site plan shows 32 parking stalls, which includes 2 ADA stalls. Parking is provided around the periphery of the building. The parking lot dimension meets the zoning standards with 9' x 19' stalls and 24' wide aisles. The parking requirements are met.
- <u>Open Space Requirements</u>: This property is located within the HWY-1 Highway Commercial Zoning District. This zoning district requires that open space/landscaping requirements be provided at the rate of 10% of the total

development site area excluding the perimeter setback area. Following is a summary of the landscape plan that details how this provision is met.

New Development Site	43,464 SF	
Required Open/Green Space	4,346 SF	10%
Provided Open/Green Space	8,316 SF	<b>19%</b>

Landscaping is shown throughout the site, both around the building as well as within the parking lot, and along the streets within required setbacks. **The open green space exceeds the minimum requirement and is well distributed.** 

5) <u>Landscaping:</u> The HWY-1 Highway Commercial Zoning District requires minimum landscaping at the rate of 0.02 points per sq. ft. of total development site area. This can be achieved with the planting a combination of trees and shrubbery. A minimum of 0.75 points per linear foot of street frontage shall be planted with Street tree plantings. In addition, parking lot landscaping requirements must be met, including peripheral landscape screening and parking lot trees according to City Code Section 26-220(i).

Peripheral landscaping requirements for parking lots include placement of continuous landscaped strip not less than 5 feet in width and at least three feet in height, and one tree for every 50 lineal feet of landscaping barrier to screen the parking areas from the public streets and abutting lots. And Internal landscaping requirement includes placement of one overstory tree for every 21 parking stalls to shade the internal parking areas.

Overall, the total required landscaping points is 1,184 points which include 869 site area points and 315 street frontage points. In response, the applicant proposes landscaping points summing to 1,305 Points (945 site points & 360 street frontage points). Planting point details can be seen in the attached landscaping plan for review.

Also, 3 parking lot trees and 4 peripheral landscaping trees are required as per calculation, in response applicant proposes 3 parking lot trees and 4 peripheral landscaping trees. Shrubs are shown around the periphery of the parking lot to meet the screening requirement. Overall, landscaping on the site is well distributed on all four sides of the building including parking lot screening with shrubs and trees, landscaping islands with trees and ground cover in remaining areas. Landscaping requirements are met.

6) <u>Design Review:</u> As per HWY-1 Highway Commercial Zoning district, all structures established within the district shall be reviewed for architectural compatibility with surrounding structures. The review must also focus on building materials, exterior materials on all sides, coloration, roof-line, size, and location of windows and doors, facades, and signage. Overall, staff finds that the proposed building design meets the zoning standards based on the following analysis.

Proportion: The relationship between the width and height of the front elevations of adjacent buildings shall be considered in the construction or alteration of a building; the relationship of width to height of windows and doors of adjacent buildings shall be considered in the construction or alteration of a building.

The scale and proportion of the proposed new building will be similar to other nearby establishments. It is 1-story with variable wall heights ranging from 18 feet to 24 feet. The neighboring buildings to south and west have similar dimensions. Staff finds that the proposal is consistent with neighboring buildings and with the height allowances in the zoning district.

Roof shape, pitch, and direction: The similarity or compatibility of the shape, pitch, and direction of roofs in the immediate area shall be considered in the construction or alteration of a building.

The adjacent buildings utilize flat roofs with a parapet around the edge. The proposed new building will likewise utilize a flat roof with metal coping around the edge. Also, the new proposed building will include enhanced entrance features like adding more mass and heights than the rest of the building. The proposed entrance area within the building will enhance the building façade. Staff finds that the proposed design matches the existing roofing styles of the neighboring building.

Pattern: Alternating solids and openings (wall to windows and doors) in the front facade and sides and rear of a building create a rhythm observable to viewers. This pattern of solids and openings shall be considered in the construction or alteration of a building.

The new building will be constructed of an aluminum curtain wall system on west and south facade, aluminum storefront windows, glass and doors on all the façades of the building. The building design shows a good balance of solids and openings throughout the building. Placements of all the openings are well distributed throughout the building. Overall, the building pattern meets the city's standards.

Materials and texture: Materials and texture. The similarity or compatibility of existing materials and textures on the exterior walls and roofs of buildings in the immediate area shall be considered in the construction or alteration of a building. A building or alteration shall be considered compatible if the materials and texture used are appropriate in the context of other buildings in the immediate area.

In addition to the fenestration (windows and doors), brick masonry, stone masonry, aluminum composite panels, and two contrasting tones of fiber cement exterior cladding are the exterior materials proposed for the new building. The stone masonry is mostly laid out throughout the perimeter of the building in the lower area of the facades, while the upper area of the façade is a mix of fiber cement panels, brick and aluminum composite materials. All the building walls are topped with metal coping and the openings are equipped with aluminum sunshade. In total, approximately 60% of the building will be made up of brick and stone masonry, 25% mixture of aluminum composite panels and fiber cement panels, and 15% glass. The proposed materials and texture choices demonstrate a high quality of design and will enhance the overall appearance of the building and the neighborhood.

Color: The similarity or compatibility of existing colors of exterior walls and roofs of buildings in the area shall be considered in the construction or alteration of a building.

The new building will primarily include a mix of grey, brown and ivory tones. The façade will also include two contrasting tones of metal coping that will enhance the architectural elements of the building.

Architectural features: Architectural features, including but not limited to, cornices, entablatures, doors, windows, shutters, and fanlights, prevailing in the immediate area, shall be considered in the construction or alteration of a building. It is not intended that the details of existing buildings be duplicated precisely, but those features should be regarded as suggestive of the extent, nature, and scale of details that would be appropriate on new buildings or alterations.

The design of the building is contemporary in nature, with a good balance between opening sizes and solid masses of the building. Architectural features of the new building include flat roof with metal coping, double-heighted entrance area of the building located in the south-west corner of building. The building will mostly utilize a flat roof except for the entrance area. The color choice also stands out while the materials are generally consistent with the neighbors.

- 7) <u>Trash Dumpster Site</u>: The dumpster enclosure is located in the south-east corner of the site, behind the building. Trash enclosure is about 7 feet in height and will have similar exterior materials as the main building, including stone masonry in the lower area and brick masonry on the upper areas of the enclosure separated by stone band. Dumpster enclosure will have painted steel doors as openings. The placement of the dumpster and its design meet City standards.
- 8) <u>Lighting:</u> The HWY-1 District regulations do not have specific lighting design guidelines. The applicant has proposed both wall mount lights to highlight the building on all four sides and pole lights at three different locations of the site. The lights will be LED luminaires with a single head that light the parking lot on the site. All the lights are downcast and fully shielded to prevent spillover light on to adjacent properties. A photometric plan has been attached to the packet for review. Lighting is acceptable.



9) <u>Signage:</u> For the proposed new building, two wall signs are illustrated on the building; one facing south and another facing west. As per code, wall sign areas cannot exceed 20 percent of the surface area of the single wall to which it is affixed. No more than two wall surfaces of any single structure may be utilized for sign displays. Both wall sign areas meet the code requirement.

In addition, the applicant is proposing a free-standing monument sign in the southwestern part of the lot. As per code, the maximum allowable square footage for all free-standing signs combined is 250 square feet and the allowable sign height is 40 feet. The proposed freestanding monument sign is about 12 feet in height and 78 square feet in area, meeting the code requirements (see image below). **Proposed Signage is acceptable.** 



10)<u>Sidewalks:</u> There is a 5-foot-wide PCC sidewalk proposed in the site plan which will extend the existing sidewalk along Brandilynn Blvd. eastward up to the private drive entrance. In addition, the proposal also includes adding a 5-foot-wide sidewalk extension southward from the sidewalk along Brandilynn Blvd. to provide a pedestrian access to the site.

<u>Storm Water Management:</u> The Veridian Credit Union development will include 0.85 impervious acres. All runoff will be collected by a private storm sewer that ties into the public storm sewer along Prairie Parkway and Brandilynn Boulevard. This public storm sewer flows to the regional detention pond approximately 1,000 feet east of the project site. No on-site detention will be required since the Veridian Credit Union development falls within the area the regional detention facility was originally designed to accommodate.

Item 2.

## TECHNICAL COMMENTS

Cedar Falls Utilities (CFU) has reviewed the Hwy 1 Site Plan for the proposed Veridian Credit Union. Water, electric, gas, and communications utility services are available in accordance with the service policies of CFU. Water is available from the north side of Brandilynn Blvd and the west side of Prairie Parkway. Natural gas is available from the east side of Prairie Parkway and the south side of Brandilynn Blvd. There is an 8" water service stub into the property. If it is not used, it is required to be abandoned at the water main per the CFU water service policy. Cedar Falls Utilities will install and own the gas service. Coordinate gas meter location and building load with CFU Gas & Water Department. The site plan and the landscaping plan shows paving and trees in the utility easements. Any future repair or replacement of concrete or special surfaces of the parking, driveway, and other landscaping features due to utility work is the responsibility of the property owner and will be done at the property owner's expense.

Major technical comments from the City's Technical Review Committee have been addressed by the applicant.

A courtesy notice to surrounding property owners was mailed on July 1, 2022.

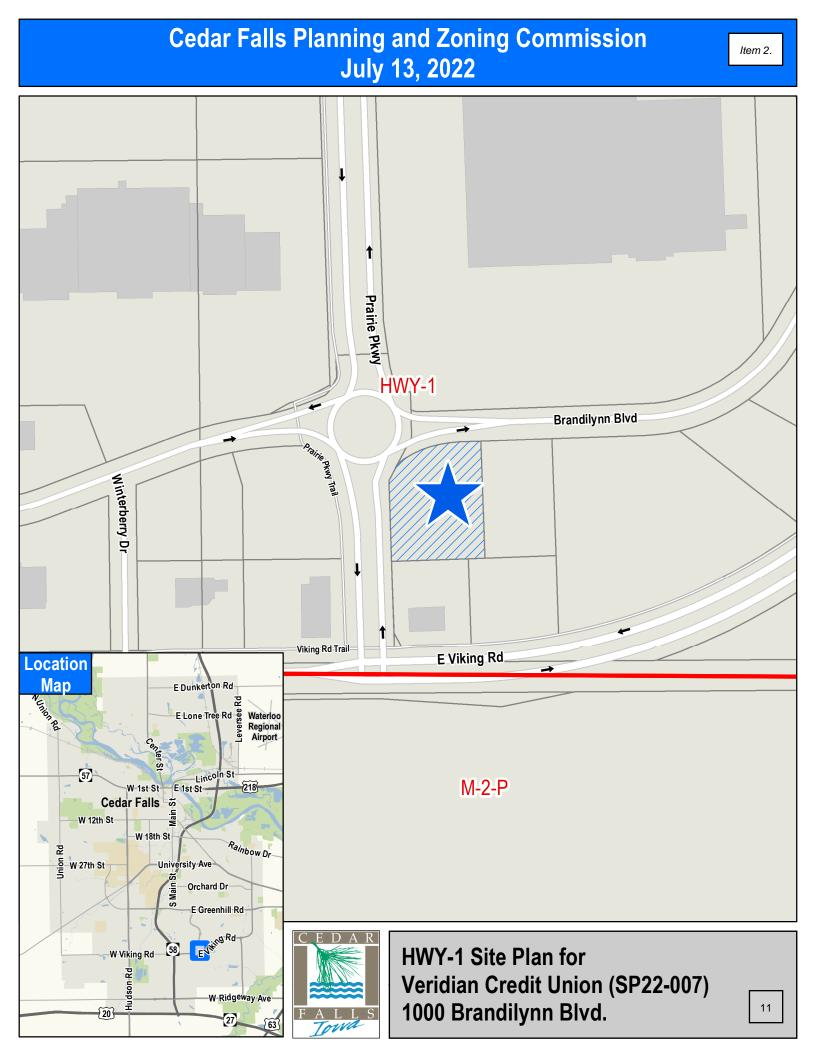
## STAFF RECOMMENDATION

The Community Development Department has reviewed the proposed site plan for Veridian Credit Union and recommends approval, subject to the following conditions:

- 1. Any comments or direction specified by the Planning and Zoning Commission
- 2. Conform to all city staff recommendations and technical requirements

## PLANNING & ZONING COMMISSION


Introduction & Discussion 7/13/2021



		VNER: RIDIAN CREDIT UNION			
I	580	DS ROCKWELL DR. NE DAR RAPIDS, IA 52402			
	CON	NTACT: MARK KOPPEDRY (319)236.5600	ſER		
		PLICANT:			
	PRI	MUS COMPANIES 8TH AVENUE SE			
	CED	DAR RAPIDS IOWA, 5240 NTACT: CHRISTOPHER W			
		(319)853.1241			
	<u>PR</u>	OJECT TEAM:			
		VIL ENGINEER:			
	171	SSON, INC. 7 INGERSOLL AVENUE SI 5 MOINES, IA 50309	UITE 111		
	CON	NTACT: BRAD FREEMAN (515)331.6517			
		IRVEYOR:			
	OLS	SSON, INC. 7 INGERSOLL AVENUE S	LIITE 111		
	DES	S MOINES, IA 50309 NTACT: SCOTT CATRON			
		(515)331.6517			
		<u>CHITECT:</u> MUS COMPANIES			
	CED	8TH AVENUE SE DAR RAPIDS IOWA, 5240			
		NTACT: CHRISTOPHER W/ (319)853.1241	AND		
		GAL DESCRIPTION:			
	ĊOM	MITMENT NO.: NCS-107619	94-OMHA)		
	LOT	1, PINNACLE PRAIRIE COM	MERCIAL SOUTH PHASE V, CED	AR FALLS, BLACK HAWK COUNTY, I	IOWA.
		RTICAL DATUM:	DATUM OF 1988 (NAVD88		
		TN DERIVED - US SURV			
	SIT	E CONTROL:	CP# 503	CP# 507	CP# 509
	N: 8	8840134.4770'	N: <sup>"</sup> 8840130.1640' E: 15450407.6500'	CP# 507 N: 8839659.1330' E: 15450237.1800' ELEV: 946.15' DESCRIPTION: FOUND	N: <sup>"</sup> 8839654.9900' E: 15450708.7500'
		V: 936.91' CRIPTION: FOUND	ELEV: 945.73' DESCRIPTION: FOUND	ELEV: 946.15' DESCRIPTION: FOUND	ELEV: 934.65' DESCRIPTION: FOUND
	MAG	S NAIL	MAG NAIL	MAG NAIL	MAG NAIL
	0.1				
		J <u>RVEY METADATA :</u> EAR UNIT: US SURVEY F	FOOT		
		STEM: NORTH AMERICAN		_	
			INATE SYSTEM - ZONE 5 (V		
лке	VER REF	ERENCED TO THE NORTH	DID MODEL – GEOID12A (CON H AMERICAN VERTICAL DATU	IUS) JM OF 1988	
atu	ALL	DISTANCES AND BEARI	NGS SHOWN HEREON ARE P	ROJECTED	
UVER:			THE PRECEDING PROJECTION		
		WORK.			
gwb.	GRI	D BEARINGS SHOWN HEF	S GEODETIC NORTH. NOTE TH REON (OR IMPLIED BY GRID		
660		DRDINATES) DO NOT EQU RIDIAN CONVERGENCE.	JAL GEODETIC BEARINGS DU	E TO	
CUIZA_					
<					
-					
	GENI	ERAL NOTES:			
	<u>GENI</u> 1. 2.			, AND FEDERAL APPLICABLE L DRDANCE WITH THE PROJECT S	
	1.	ALL WORK SHALL CONF ALL WORK AND CONST STANDARD SPECIFICATI	RUCTION SHALL BE IN ACCO ONS, PLANS AND DETAILS S	ORDANCE WITH THE PROJECT S SHOWN HEREIN, AND THE 2020	PECIFICATIONS, THE CITY OF CEDAR FALLS
10111011101	1.	ALL WORK SHALL CONF ALL WORK AND CONST STANDARD SPECIFICATI SPECIFICATIONS (SUDA STRINGENT SHALL APP	RUCTION SHALL BE IN ACCO ONS, PLANS AND DETAILS S S), LATEST EDITION. IN THE LY.	ORDANCE WITH THE PROJECT S SHOWN HEREIN, AND THE 2020 E CASE OF A CONFLICT BETWE	PECIFICATIONS, THE CITY OF CEDAR FALLS IOWA STATEWIDE URBAN DESIGN AND EN VARYING SPECIFICATIONS, THE MOST
s \sneets \GNCV \C_ I ILUI	1. 2.	ALL WORK SHALL CONF ALL WORK AND CONST STANDARD SPECIFICATI SPECIFICATIONS (SUDA STRINGENT SHALL APP THE CONTRACTOR SHA SPECIFICATIONS AS AP	RUCTION SHALL BE IN ACCO ONS, PLANS AND DETAILS S S), LATEST EDITION. IN THE LY. LL HAVE IN HIS POSSESSION PROVED BY THE APPROPRIA	ORDANCE WITH THE PROJECT S SHOWN HEREIN, AND THE 2020 E CASE OF A CONFLICT BETWE N AT ALL TIMES ONE (1) SIGNE ATE GOVERNING AGENCY AND C	PECIFICATIONS, THE CITY OF CEDAR FALLS
s \sneets \GNCV \C_ I ILUI	1. 2.	ALL WORK SHALL CONF ALL WORK AND CONST STANDARD SPECIFICATI SPECIFICATIONS (SUDAS STRINGENT SHALL APP THE CONTRACTOR SHA SPECIFICATIONS AS AP CHANGE OR DEVIATE F GOVERNING AGENCY. THE CONTRACTOR SHA	RUCTION SHALL BE IN ACCO ONS, PLANS AND DETAILS S S), LATEST EDITION. IN THE LY. LL HAVE IN HIS POSSESSION PROVED BY THE APPROPRIA ROM THESE PLANS WITHOUT LL BE RESPONSIBLE FOR AL	ORDANCE WITH THE PROJECT S SHOWN HEREIN, AND THE 2020 E CASE OF A CONFLICT BETWE A TE GOVERNING AGENCY AND C FFIRST OBTAINING WRITTEN AP L JOB SITE SAFETY ON THE P	PECIFICATIONS, THE CITY OF CEDAR FALLS IOWA STATEWIDE URBAN DESIGN AND EN VARYING SPECIFICATIONS, THE MOST ED COPY OF THE PLANS, STANDARDS, AND OWNER. THE CONTRACTOR SHALL NOT PROVAL FROM THE OWNER, ENGINEER, AND PROJECT. THIS SHALL INCLUDE THE
Plans \Sneets \GNCV \C_ I ILUI	1. 2. 3.	ALL WORK SHALL CONF ALL WORK AND CONST STANDARD SPECIFICATI SPECIFICATIONS (SUDAS STRINGENT SHALL APP THE CONTRACTOR SHA SPECIFICATIONS AS AP CHANGE OR DEVIATE F GOVERNING AGENCY. THE CONTRACTOR SHA SAFETY OF HIS OWN P SITE SAFETY SHALL CO	RUCTION SHALL BE IN ACCO ONS, PLANS AND DETAILS S S), LATEST EDITION. IN THE LY. LL HAVE IN HIS POSSESSION PROVED BY THE APPROPRIA ROM THESE PLANS WITHOUT LL BE RESPONSIBLE FOR AL PERSONNEL, SUBCONTRACTOR OMPLY WITH ALL LOCAL, STA	ORDANCE WITH THE PROJECT S SHOWN HEREIN, AND THE 2020 E CASE OF A CONFLICT BETWE AT ALL TIMES ONE (1) SIGNE ATE GOVERNING AGENCY AND C FIRST OBTAINING WRITTEN AP L JOB SITE SAFETY ON THE P RS, ALL VISITORS TO THE SITE, ATE, AND FEDERAL REGULATION	PECIFICATIONS, THE CITY OF CEDAR FALLS IOWA STATEWIDE URBAN DESIGN AND EN VARYING SPECIFICATIONS, THE MOST ED COPY OF THE PLANS, STANDARDS, AND OWNER. THE CONTRACTOR SHALL NOT PROVAL FROM THE OWNER, ENGINEER, AND PROJECT. THIS SHALL INCLUDE THE , AND THE GENERAL PUBLIC. ALL JOB NS AND CODES, AND ENSURE COMPLIANCE
Plans \Sheets \GNCV \C_ I ILUI	1. 2. 3.	ALL WORK SHALL CONF ALL WORK AND CONST STANDARD SPECIFICATI SPECIFICATIONS (SUDAS STRINGENT SHALL APP THE CONTRACTOR SHA SPECIFICATIONS AS AP CHANGE OR DEVIATE F GOVERNING AGENCY. THE CONTRACTOR SHA SAFETY OF HIS OWN P SITE SAFETY SHALL CO INCLUDING, BUT NOT L THE CONTRACTOR SHA	RUCTION SHALL BE IN ACCO ONS, PLANS AND DETAILS S S), LATEST EDITION. IN THE LY. LL HAVE IN HIS POSSESSION PROVED BY THE APPROPRIA ROM THESE PLANS WITHOUT LL BE RESPONSIBLE FOR AL PERSONNEL, SUBCONTRACTOR OMPLY WITH ALL LOCAL, STA IMITED TO, THE OCCUPATION LL CONTACT IOWA ONE-CAL	ORDANCE WITH THE PROJECT S SHOWN HEREIN, AND THE 2020 E CASE OF A CONFLICT BETWE ATE GOVERNING AGENCY AND C FIRST OBTAINING WRITTEN AP L JOB SITE SAFETY ON THE P RS, ALL VISITORS TO THE SITE, ATE, AND FEDERAL REGULATION IAL SAFETY AND HEALTH ADMI L AT #811 OR 800-292-8989	PECIFICATIONS, THE CITY OF CEDAR FALLS IOWA STATEWIDE URBAN DESIGN AND EN VARYING SPECIFICATIONS, THE MOST ED COPY OF THE PLANS, STANDARDS, AND OWNER. THE CONTRACTOR SHALL NOT PROVAL FROM THE OWNER, ENGINEER, AND ROJECT. THIS SHALL INCLUDE THE AND THE GENERAL PUBLIC. ALL JOB
reliminary Plans Sneets GNUV VG_11LU1	1. 2. 3. 4.	ALL WORK SHALL CONF ALL WORK AND CONST STANDARD SPECIFICATI SPECIFICATIONS (SUDAS STRINGENT SHALL APP THE CONTRACTOR SHA SPECIFICATIONS AS AP CHANGE OR DEVIATE F GOVERNING AGENCY. THE CONTRACTOR SHA SAFETY OF HIS OWN P SITE SAFETY SHALL CO INCLUDING, BUT NOT L THE CONTRACTOR SHA WEEKENDS AND HOLIDA THE LOCATIONS OF EX	RUCTION SHALL BE IN ACCO ONS, PLANS AND DETAILS S S), LATEST EDITION. IN THE LY. LL HAVE IN HIS POSSESSION PROVED BY THE APPROPRIA ROM THESE PLANS WITHOUT LL BE RESPONSIBLE FOR AL PERSONNEL, SUBCONTRACTOR OMPLY WITH ALL LOCAL, STA IMITED TO, THE OCCUPATION LL CONTACT IOWA ONE-CAL AYS) IN ADVANCE OF ANY E ISTING UTILITIES AND STRUC	ORDANCE WITH THE PROJECT S SHOWN HEREIN, AND THE 2020 E CASE OF A CONFLICT BETWE ATE GOVERNING AGENCY AND C FIRST OBTAINING WRITTEN AP CL JOB SITE SAFETY ON THE P RS, ALL VISITORS TO THE SITE, ATE, AND FEDERAL REGULATION AL SAFETY AND HEALTH ADMI LL AT #811 OR 800-292-8989 EXCAVATION.	PECIFICATIONS, THE CITY OF CEDAR FALLS IOWA STATEWIDE URBAN DESIGN AND EN VARYING SPECIFICATIONS, THE MOST ED COPY OF THE PLANS, STANDARDS, AND OWNER. THE CONTRACTOR SHALL NOT PROVAL FROM THE OWNER, ENGINEER, AND PROJECT. THIS SHALL INCLUDE THE , AND THE GENERAL PUBLIC. ALL JOB NS AND CODES, AND ENSURE COMPLIANCE INISTRATION (OSHA) REQUIREMENTS. A MINIMUM OF 48 HOURS (EXCLUDING ARE APPROXIMATE AND HAVE BEEN
toCAD \Preliminary Plans \Sheets \GNCV \C_11L01 5599	1. 2. 3. 4.	ALL WORK SHALL CONF ALL WORK AND CONST STANDARD SPECIFICATI SPECIFICATIONS (SUDAS STRINGENT SHALL APP THE CONTRACTOR SHA SPECIFICATIONS AS AP CHANGE OR DEVIATE F GOVERNING AGENCY. THE CONTRACTOR SHA SAFETY OF HIS OWN P SITE SAFETY SHALL CO INCLUDING, BUT NOT L THE CONTRACTOR SHA WEEKENDS AND HOLIDA THE LOCATIONS OF EXI SHOWN FROM AVAILABI WHICH IS NOT PRESENT	RUCTION SHALL BE IN ACCO ONS, PLANS AND DETAILS S S), LATEST EDITION. IN THE LY. LL HAVE IN HIS POSSESSION PROVED BY THE APPROPRIA ROM THESE PLANS WITHOUT LL BE RESPONSIBLE FOR AL PERSONNEL, SUBCONTRACTOR OMPLY WITH ALL LOCAL, STA IMITED TO, THE OCCUPATION LL CONTACT IOWA ONE-CAL AYS) IN ADVANCE OF ANY E ISTING UTILITIES AND STRUC LE SURVEYS AND/OR RECOR TLY KNOWN OR SHOWN. IT	ORDANCE WITH THE PROJECT S SHOWN HEREIN, AND THE 2020 E CASE OF A CONFLICT BETWE ATE GOVERNING AGENCY AND C FIRST OBTAINING WRITTEN AP L JOB SITE SAFETY ON THE P RS, ALL VISITORS TO THE SITE, ATE, AND FEDERAL REGULATION IAL SAFETY AND HEALTH ADMI L AT #811 OR 800-292-8989 EXCAVATION. TURES SHOWN ON THE PLANS RDS. THERE MAY BE ADDITION IS THE CONTRACTOR'S RESPON	PECIFICATIONS, THE CITY OF CEDAR FALLS IOWA STATEWIDE URBAN DESIGN AND EN VARYING SPECIFICATIONS, THE MOST ED COPY OF THE PLANS, STANDARDS, AND OWNER. THE CONTRACTOR SHALL NOT PROVAL FROM THE OWNER, ENGINEER, AND PROJECT. THIS SHALL INCLUDE THE , AND THE GENERAL PUBLIC. ALL JOB NS AND CODES, AND ENSURE COMPLIANCE INISTRATION (OSHA) REQUIREMENTS. A MINIMUM OF 48 HOURS (EXCLUDING ARE APPROXIMATE AND HAVE BEEN IAL UTILITIES PRESENT, THE EXISTENCE OF NSIBILITY TO DETERMINE THEIR EXISTENCE,
toCAD \Preliminary Plans \Sheets \GNCV \C_11L01 5599	1. 2. 3. 4.	ALL WORK SHALL CONF ALL WORK AND CONST STANDARD SPECIFICATI SPECIFICATIONS (SUDAS STRINGENT SHALL APP THE CONTRACTOR SHA SPECIFICATIONS AS AP CHANGE OR DEVIATE F GOVERNING AGENCY. THE CONTRACTOR SHA SAFETY OF HIS OWN P SITE SAFETY SHALL CO INCLUDING, BUT NOT L THE CONTRACTOR SHA WEEKENDS AND HOLIDA THE LOCATIONS OF EXI SHOWN FROM AVAILABI WHICH IS NOT PRESENT EXACT LOCATION/SIZE, INCLUDE, AT NO ADDIT	RUCTION SHALL BE IN ACCO ONS, PLANS AND DETAILS S S), LATEST EDITION. IN THE LY. LL HAVE IN HIS POSSESSION PROVED BY THE APPROPRIA ROM THESE PLANS WITHOUT LL BE RESPONSIBLE FOR AL PERSONNEL, SUBCONTRACTOR OMPLY WITH ALL LOCAL, STA IMITED TO, THE OCCUPATION LL CONTACT IOWA ONE-CAL AYS) IN ADVANCE OF ANY E ISTING UTILITIES AND STRUC LE SURVEYS AND/OR RECOR TLY KNOWN OR SHOWN. IT ADEQUATELY PROTECT/SUF IONAL COST, ANY POTHOLIN	ORDANCE WITH THE PROJECT S SHOWN HEREIN, AND THE 2020 E CASE OF A CONFLICT BETWE ATE GOVERNING AGENCY AND C TE GOVERNING AGENCY AND C TERST OBTAINING WRITTEN AP S, ALL VISITORS TO THE SITE, ATE, AND FEDERAL REGULATION IAL SAFETY AND HEALTH ADMI L AT #811 OR 800-292-8989 EXCAVATION. TURES SHOWN ON THE PLANS RDS. THERE MAY BE ADDITION IS THE CONTRACTOR'S RESPON PORT, AND TO AVOID DAMAGE G OR EXPLORATORY EXCAVATION	PECIFICATIONS, THE CITY OF CEDAR FALLS IOWA STATEWIDE URBAN DESIGN AND EN VARYING SPECIFICATIONS, THE MOST ED COPY OF THE PLANS, STANDARDS, AND OWNER. THE CONTRACTOR SHALL NOT PROVAL FROM THE OWNER, ENGINEER, AND PROJECT. THIS SHALL INCLUDE THE , AND THE GENERAL PUBLIC. ALL JOB NS AND CODES, AND ENSURE COMPLIANCE INISTRATION (OSHA) REQUIREMENTS. A MINIMUM OF 48 HOURS (EXCLUDING ARE APPROXIMATE AND HAVE BEEN IAL UTILITIES PRESENT, THE EXISTENCE OF NSIBILITY TO DETERMINE THEIR EXISTENCE, E THERETO. THE CONTRACTOR SHALL ONS NECESSARY TO LOCATE EXISTING
toCAD \Preliminary Plans \Sheets \GNCV \C_11L01 5599	1. 2. 3. 4.	ALL WORK SHALL CONF ALL WORK AND CONST STANDARD SPECIFICATI SPECIFICATIONS (SUDAS STRINGENT SHALL APP THE CONTRACTOR SHA SPECIFICATIONS AS AP CHANGE OR DEVIATE F GOVERNING AGENCY. THE CONTRACTOR SHA SAFETY OF HIS OWN P SITE SAFETY SHALL CO INCLUDING, BUT NOT L THE CONTRACTOR SHA WEEKENDS AND HOLIDA THE LOCATIONS OF EXI SHOWN FROM AVAILABI WHICH IS NOT PRESENT EXACT LOCATION/SIZE, INCLUDE, AT NO ADDIT UTILITIES. UTILITIES SF REVISIONS ARE NECESS	RUCTION SHALL BE IN ACCO ONS, PLANS AND DETAILS S S), LATEST EDITION. IN THE LY. LL HAVE IN HIS POSSESSION PROVED BY THE APPROPRIA ROM THESE PLANS WITHOUT LL BE RESPONSIBLE FOR AL PERSONNEL, SUBCONTRACTOR OMPLY WITH ALL LOCAL, STA IMITED TO, THE OCCUPATION LL CONTACT IOWA ONE-CAL AYS) IN ADVANCE OF ANY E ISTING UTILITIES AND STRUC LE SURVEYS AND/OR RECOR TLY KNOWN OR SHOWN. IT ADEQUATELY PROTECT/SUF IONAL COST, ANY POTHOLIN HALL BE LOCATED SUFFICIEN SARY DUE TO ACTUAL LOCA	DRDANCE WITH THE PROJECT S SHOWN HEREIN, AND THE 2020 E CASE OF A CONFLICT BETWE ATE GOVERNING AGENCY AND C FIRST OBTAINING WRITTEN AP L JOB SITE SAFETY ON THE P RS, ALL VISITORS TO THE SITE, ATE, AND FEDERAL REGULATION IAL SAFETY AND HEALTH ADMI L AT #811 OR 800-292-8989 EXCAVATION. TURES SHOWN ON THE PLANS RDS. THERE MAY BE ADDITION IS THE CONTRACTOR'S RESPON PORT, AND TO AVOID DAMAGE IG OR EXPLORATORY EXCAVATION INTLY AHEAD OF CONSTRUCTION	PECIFICATIONS, THE CITY OF CEDAR FALLS IOWA STATEWIDE URBAN DESIGN AND EN VARYING SPECIFICATIONS, THE MOST ED COPY OF THE PLANS, STANDARDS, AND OWNER. THE CONTRACTOR SHALL NOT PROVAL FROM THE OWNER, ENGINEER, AND PROVAL FROM THE OWNER, ENGINEER, AND PROJECT. THIS SHALL INCLUDE THE , AND THE GENERAL PUBLIC. ALL JOB NS AND CODES, AND ENSURE COMPLIANCE INISTRATION (OSHA) REQUIREMENTS. A MINIMUM OF 48 HOURS (EXCLUDING ARE APPROXIMATE AND HAVE BEEN IAL UTILITIES PRESENT, THE EXISTENCE OF NSIBILITY TO DETERMINE THEIR EXISTENCE, THERETO. THE CONTRACTOR SHALL ONS NECESSARY TO LOCATE EXISTING I TO PERMIT REVISIONS TO PLANS IF DAMAGE TO UTILITIES AND STRUCTURES
40-Design \autoCAD \Preliminary Plans \Sheets \GNCV \C_11L01 _PTBLK_A2105599	1.         2.         3.         4.         5.         6.	ALL WORK SHALL CONF ALL WORK AND CONST STANDARD SPECIFICATI SPECIFICATIONS (SUDAS STRINGENT SHALL APP THE CONTRACTOR SHA SPECIFICATIONS AS AP CHANGE OR DEVIATE F GOVERNING AGENCY. THE CONTRACTOR SHA SAFETY OF HIS OWN P SITE SAFETY SHALL CO INCLUDING, BUT NOT L THE CONTRACTOR SHA WEEKENDS AND HOLIDA THE LOCATIONS OF EXI SHOWN FROM AVAILABI WHICH IS NOT PRESENT EXACT LOCATION/SIZE, INCLUDE, AT NO ADDIT UTILITIES. UTILITIES SI REVISIONS ARE NECESS SHALL BE REPAIRED B AGENCY AND/OR THE	RUCTION SHALL BE IN ACCO ONS, PLANS AND DETAILS S S), LATEST EDITION. IN THE LY. LL HAVE IN HIS POSSESSION PROVED BY THE APPROPRIA ROM THESE PLANS WITHOUT LL BE RESPONSIBLE FOR AL PERSONNEL, SUBCONTRACTOR DMPLY WITH ALL LOCAL, STA IMITED TO, THE OCCUPATION LL CONTACT IOWA ONE-CAL AYS) IN ADVANCE OF ANY E ISTING UTILITIES AND STRUC LE SURVEYS AND/OR RECOR TLY KNOWN OR SHOWN. IT ADEQUATELY PROTECT/SUF IONAL COST, ANY POTHOLIN HALL BE LOCATED SUFFICIEN SARY DUE TO ACTUAL LOCA Y THE CONTRACTOR AT THE UTILITY OWNER.	DRDANCE WITH THE PROJECT S SHOWN HEREIN, AND THE 2020 E CASE OF A CONFLICT BETWEI AT ALL TIMES ONE (1) SIGNE ATE GOVERNING AGENCY AND C FIRST OBTAINING WRITTEN AP L JOB SITE SAFETY ON THE P RS, ALL VISITORS TO THE SITE, ATE, AND FEDERAL REGULATION NAL SAFETY AND HEALTH ADMI L AT #811 OR 800-292-8989 EXCAVATION. TURES SHOWN ON THE PLANS RDS. THERE MAY BE ADDITION IS THE CONTRACTOR'S RESPON PPORT, AND TO AVOID DAMAGE G OR EXPLORATORY EXCAVATION TION OF EXISTING FACILITIES. I CONTRACTOR'S EXPENSE TO	PECIFICATIONS, THE CITY OF CEDAR FALLS IOWA STATEWIDE URBAN DESIGN AND EN VARYING SPECIFICATIONS, THE MOST ED COPY OF THE PLANS, STANDARDS, AND OWNER. THE CONTRACTOR SHALL NOT PROVAL FROM THE OWNER, ENGINEER, AND ROJECT. THIS SHALL INCLUDE THE , AND THE GENERAL PUBLIC. ALL JOB NS AND CODES, AND ENSURE COMPLIANCE INISTRATION (OSHA) REQUIREMENTS. A MINIMUM OF 48 HOURS (EXCLUDING ARE APPROXIMATE AND HAVE BEEN IAL UTILITIES PRESENT, THE EXISTENCE OF NSIBILITY TO DETERMINE THEIR EXISTENCE, THERETO. THE CONTRACTOR SHALL ONS NECESSARY TO LOCATE EXISTING IN TO PERMIT REVISIONS TO PLANS IF DAMAGE TO UTILITIES AND STRUCTURES THE SATISFACTION OF THE GOVERNING
a \4U-Design \AutoCAD \Preliminary Plans \Sheets \GNCV \C_1   ILU1 C_PTBLK_A2105599	1.         2.         3.         4.         5.         6.         7.	ALL WORK SHALL CONF ALL WORK AND CONST STANDARD SPECIFICATI SPECIFICATIONS (SUDAS STRINGENT SHALL APP THE CONTRACTOR SHA SPECIFICATIONS AS AP CHANGE OR DEVIATE F GOVERNING AGENCY. THE CONTRACTOR SHA SAFETY OF HIS OWN P SITE SAFETY SHALL CO INCLUDING, BUT NOT L THE CONTRACTOR SHA WEEKENDS AND HOLIDA THE LOCATIONS OF EXI SHOWN FROM AVAILABI WHICH IS NOT PRESENT EXACT LOCATION/SIZE, INCLUDE, AT NO ADDIT UTILITIES. UTILITIES SH REVISIONS ARE NECESS SHALL BE REPAIRED B AGENCY AND/OR THE ALL MATERIALS SHALL APPROVAL BY THE OW	RUCTION SHALL BE IN ACCO ONS, PLANS AND DETAILS S S), LATEST EDITION. IN THE LY. LL HAVE IN HIS POSSESSION PROVED BY THE APPROPRIA ROM THESE PLANS WITHOUT LL BE RESPONSIBLE FOR AL PERSONNEL, SUBCONTRACTOR OMPLY WITH ALL LOCAL, STA IMITED TO, THE OCCUPATION LL CONTACT IOWA ONE-CAL AYS) IN ADVANCE OF ANY E ISTING UTILITIES AND STRUC LE SURVEYS AND/OR RECOR TLY KNOWN OR SHOWN. IT ADEQUATELY PROTECT/SUF IONAL COST, ANY POTHOLIN HALL BE LOCATED SUFFICIEN SARY DUE TO ACTUAL LOCA Y THE CONTRACTOR AT THE UTILITY OWNER. BE NEW UNLESS OTHERWISE INER OR THE OWNER'S REPR	DRDANCE WITH THE PROJECT S SHOWN HEREIN, AND THE 2020 E CASE OF A CONFLICT BETWE ATE GOVERNING AGENCY AND C FIRST OBTAINING WRITTEN AP L JOB SITE SAFETY ON THE P RS, ALL VISITORS TO THE SITE, ATE, AND FEDERAL REGULATION VAL SAFETY AND HEALTH ADMI L AT #811 OR 800-292-8989 EXCAVATION. TURES SHOWN ON THE PLANS RDS. THERE MAY BE ADDITION IS THE CONTRACTOR'S RESPON PORT, AND TO AVOID DAMAGE IG OR EXPLORATORY EXCAVATION TION OF EXISTING FACILITIES. I CONTRACTOR'S EXPENSE TO E INDICATED IN THE PLANS, AN RESENTATIVE.	PECIFICATIONS, THE CITY OF CEDAR FALLS IOWA STATEWIDE URBAN DESIGN AND EN VARYING SPECIFICATIONS, THE MOST ED COPY OF THE PLANS, STANDARDS, AND OWNER. THE CONTRACTOR SHALL NOT PROVAL FROM THE OWNER, ENGINEER, AND PROJECT. THIS SHALL INCLUDE THE , AND THE GENERAL PUBLIC. ALL JOB NS AND CODES, AND ENSURE COMPLIANCE INISTRATION (OSHA) REQUIREMENTS. A MINIMUM OF 48 HOURS (EXCLUDING ARE APPROXIMATE AND HAVE BEEN IAL UTILITIES PRESENT, THE EXISTENCE OF NSIBILITY TO DETERMINE THEIR EXISTENCE, E THERETO. THE CONTRACTOR SHALL ONS NECESSARY TO LOCATE EXISTING I TO PERMIT REVISIONS TO PLANS IF DAMAGE TO UTILITIES AND STRUCTURES THE SATISFACTION OF THE GOVERNING ND SHALL BE SUBJECT TO INSPECTION AND
A \4U-Design \AutoCAU \Preliminary Plans \Sheets \GNCV \C_I   IL01 C_PTBLK_A2105599	1.         2.         3.         4.         5.         6.	ALL WORK SHALL CONF ALL WORK AND CONST STANDARD SPECIFICATI SPECIFICATIONS (SUDAS STRINGENT SHALL APP THE CONTRACTOR SHA SPECIFICATIONS AS AP CHANGE OR DEVIATE F GOVERNING AGENCY. THE CONTRACTOR SHA SAFETY OF HIS OWN P SITE SAFETY SHALL CO INCLUDING, BUT NOT L THE CONTRACTOR SHA WEEKENDS AND HOLIDA THE LOCATIONS OF EXI SHOWN FROM AVAILABI WHICH IS NOT PRESENT EXACT LOCATION/SIZE, INCLUDE, AT NO ADDIT UTILITIES. UTILITIES SH REVISIONS ARE NECESS SHALL BE REPAIRED B AGENCY AND/OR THE ALL MATERIALS SHALL APPROVAL BY THE OW THE CONTRACTOR SHA SHOWN IN THE PLANS	RUCTION SHALL BE IN ACCO ONS, PLANS AND DETAILS S S), LATEST EDITION. IN THE LY. LL HAVE IN HIS POSSESSION PROVED BY THE APPROPRIA ROM THESE PLANS WITHOUT LL BE RESPONSIBLE FOR AL PERSONNEL, SUBCONTRACTOR OMPLY WITH ALL LOCAL, STA IMITED TO, THE OCCUPATION LL CONTACT IOWA ONE-CAL AYS) IN ADVANCE OF ANY E ISTING UTILITIES AND STRUC LE SURVEYS AND/OR RECOR TLY KNOWN OR SHOWN. IT ADEQUATELY PROTECT/SUF IONAL COST, ANY POTHOLIN HALL BE LOCATED SUFFICIEN SARY DUE TO ACTUAL LOCA Y THE CONTRACTOR AT THE UTILITY OWNER. BE NEW UNLESS OTHERWISE NER OR THE OWNER'S REPR LL CONTACT THE ENGINEER	DRDANCE WITH THE PROJECT S SHOWN HEREIN, AND THE 2020 E CASE OF A CONFLICT BETWE ATE GOVERNING AGENCY AND C FIRST OBTAINING WRITTEN AP L JOB SITE SAFETY ON THE P RS, ALL VISITORS TO THE SITE, ATE, AND FEDERAL REGULATION IAL SAFETY AND HEALTH ADMI L AT #811 OR 800-292-8989 EXCAVATION. TURES SHOWN ON THE PLANS RDS. THERE MAY BE ADDITION IS THE CONTRACTOR'S RESPON PORT, AND TO AVOID DAMAGE G OR EXPLORATORY EXCAVATION TION OF EXISTING FACILITIES. IN CONTRACTOR'S EXPENSE TO E INDICATED IN THE PLANS, AN RESENTATIVE. IMMEDIATELY UPON DISCOVERY	PECIFICATIONS, THE CITY OF CEDAR FALLS IOWA STATEWIDE URBAN DESIGN AND EN VARYING SPECIFICATIONS, THE MOST ED COPY OF THE PLANS, STANDARDS, AND OWNER. THE CONTRACTOR SHALL NOT PROVAL FROM THE OWNER, ENGINEER, AND ROJECT. THIS SHALL INCLUDE THE , AND THE GENERAL PUBLIC. ALL JOB NS AND CODES, AND ENSURE COMPLIANCE INISTRATION (OSHA) REQUIREMENTS. A MINIMUM OF 48 HOURS (EXCLUDING ARE APPROXIMATE AND HAVE BEEN IAL UTILITIES PRESENT, THE EXISTENCE OF NSIBILITY TO DETERMINE THEIR EXISTENCE, THERETO. THE CONTRACTOR SHALL ONS NECESSARY TO LOCATE EXISTING IN TO PERMIT REVISIONS TO PLANS IF DAMAGE TO UTILITIES AND STRUCTURES THE SATISFACTION OF THE GOVERNING
J5599-A\40-Design\autoCAD\Preliminary Plans\Sheets\GNCV\C_11L01 XREFS: C_PTBLK_A2105599	1.         2.         3.         4.         5.         6.         7.	ALL WORK SHALL CONF ALL WORK AND CONST STANDARD SPECIFICATI SPECIFICATIONS (SUDAS STRINGENT SHALL APP THE CONTRACTOR SHA SPECIFICATIONS AS AP CHANGE OR DEVIATE F GOVERNING AGENCY. THE CONTRACTOR SHA SAFETY OF HIS OWN P SITE SAFETY SHALL CO INCLUDING, BUT NOT L THE CONTRACTOR SHA WEEKENDS AND HOLIDA THE LOCATIONS OF EXI SHOWN FROM AVAILABI WHICH IS NOT PRESENT EXACT LOCATION/SIZE, INCLUDE, AT NO ADDIT UTILITIES. UTILITIES SH REVISIONS ARE NECESS SHALL BE REPAIRED B AGENCY AND/OR THE ALL MATERIALS SHALL APPROVAL BY THE OW THE CONTRACTOR SHA SHOWN IN THE PLANS PLANS. ALL ESTIMATES OF QUA	RUCTION SHALL BE IN ACCO ONS, PLANS AND DETAILS S S), LATEST EDITION. IN THE LY. LL HAVE IN HIS POSSESSION PROVED BY THE APPROPRIA ROM THESE PLANS WITHOUT LL BE RESPONSIBLE FOR AL PERSONNEL, SUBCONTRACTOR OMPLY WITH ALL LOCAL, STA IMITED TO, THE OCCUPATION LL CONTACT IOWA ONE-CAL AYS) IN ADVANCE OF ANY E ISTING UTILITIES AND STRUC LE SURVEYS AND/OR RECOR TLY KNOWN OR SHOWN. IT ADEQUATELY PROTECT/SUP IONAL COST, ANY POTHOLIN HALL BE LOCATED SUFFICIEN SARY DUE TO ACTUAL LOCA Y THE CONTRACTOR AT THE UTILITY OWNER. BE NEW UNLESS OTHERWISE NER OR THE OWNER'S REPR LL CONTACT THE ENGINEER AND/OR SPECIFICATIONS. IN	DRDANCE WITH THE PROJECT S SHOWN HEREIN, AND THE 2020 E CASE OF A CONFLICT BETWE ATE GOVERNING AGENCY AND C T FIRST OBTAINING WRITTEN AP L JOB SITE SAFETY ON THE P RS, ALL VISITORS TO THE SITE, ATE, AND FEDERAL REGULATION VAL SAFETY AND HEALTH ADMI L AT #811 OR 800-292-8989 EXCAVATION. TURES SHOWN ON THE PLANS RDS. THERE MAY BE ADDITION IS THE CONTRACTOR'S RESPON PORT, AND TO AVOID DAMAGE G OR EXPLORATORY EXCAVATION TION OF EXISTING FACILITIES. I CONTRACTOR'S EXPENSE TO E INDICATED IN THE PLANS, AN RESENTATIVE. IMMEDIATELY UPON DISCOVERY DO NOT SCALE DRAWINGS – U TIONAL PURPOSES ONLY. CON	PECIFICATIONS, THE CITY OF CEDAR FALLS IOWA STATEWIDE URBAN DESIGN AND EN VARYING SPECIFICATIONS, THE MOST ED COPY OF THE PLANS, STANDARDS, AND OWNER. THE CONTRACTOR SHALL NOT PROVAL FROM THE OWNER, ENGINEER, AND PROVAL FROM THE OWNER, ENGINEER, AND ROJECT. THIS SHALL INCLUDE THE AND THE GENERAL PUBLIC. ALL JOB NS AND CODES, AND ENSURE COMPLIANCE INISTRATION (OSHA) REQUIREMENTS. A MINIMUM OF 48 HOURS (EXCLUDING ARE APPROXIMATE AND HAVE BEEN IAL UTILITIES PRESENT, THE EXISTENCE OF NSIBILITY TO DETERMINE THEIR EXISTENCE, THERETO. THE CONTRACTOR SHALL ONS NECESSARY TO LOCATE EXISTING TO PERMIT REVISIONS TO PLANS IF DAMAGE TO UTILITIES AND STRUCTURES THE SATISFACTION OF THE GOVERNING ND SHALL BE SUBJECT TO INSPECTION AND Y OF ANY ERRORS OR INCONSISTENCIES USE ONLY DIMENSIONS PROVIDED ON THESE ITRACTOR AND SUBCONTRACTORS SHALL
J5599-A\40-Design\autoCAD\Preliminary Plans\Sheets\GNCV\C_11L01 XREFS: C_PTBLK_A2105599	1.         2.         3.         4.         5.         6.         7.         8.         9.	ALL WORK SHALL CONF ALL WORK AND CONST STANDARD SPECIFICATI SPECIFICATIONS (SUDAS STRINGENT SHALL APP THE CONTRACTOR SHA SPECIFICATIONS AS AP CHANGE OR DEVIATE F GOVERNING AGENCY. THE CONTRACTOR SHA SAFETY OF HIS OWN P SITE SAFETY SHALL CO INCLUDING, BUT NOT L THE CONTRACTOR SHA WEEKENDS AND HOLIDA THE LOCATIONS OF EXI SHOWN FROM AVAILABI WHICH IS NOT PRESEN EXACT LOCATION/SIZE, INCLUDE, AT NO ADDIT UTILITIES. UTILITIES SI REVISIONS ARE NECESS SHALL BE REPAIRED B AGENCY AND/OR THE ALL MATERIALS SHALL APPROVAL BY THE OW THE CONTRACTOR SHA SHOWN IN THE PLANS PLANS. ALL ESTIMATES OF QUA BE RESPONSIBLE FOR CONSTRUCT THE PROJE	RUCTION SHALL BE IN ACCO ONS, PLANS AND DETAILS S S), LATEST EDITION. IN THE LY. LL HAVE IN HIS POSSESSION PROVED BY THE APPROPRIA ROM THESE PLANS WITHOUT LL BE RESPONSIBLE FOR AL PERSONNEL, SUBCONTRACTOR OMPLY WITH ALL LOCAL, STA IMITED TO, THE OCCUPATION LL CONTACT IOWA ONE-CAL AYS) IN ADVANCE OF ANY E ISTING UTILITIES AND STRUC LE SURVEYS AND/OR RECOR TLY KNOWN OR SHOWN. IT ADEQUATELY PROTECT/SUF IONAL COST, ANY POTHOLIN HALL BE LOCATED SUFFICIEN SARY DUE TO ACTUAL LOCA Y THE CONTRACTOR AT THE UTILITY OWNER. BE NEW UNLESS OTHERWISE NER OR THE OWNER'S REPR LL CONTACT THE ENGINEER AND/OR SPECIFICATIONS. I ANTITIES ARE FOR INFORMAT DETERMINING ACTUAL QUANT ECT IN ITS ENTIRETY.	DRDANCE WITH THE PROJECT S SHOWN HEREIN, AND THE 2020 E CASE OF A CONFLICT BETWEI ATE GOVERNING AGENCY AND C FIRST OBTAINING WRITTEN AP AL JOB SITE SAFETY ON THE P RS, ALL VISITORS TO THE SITE, ATE, AND FEDERAL REGULATION IAL SAFETY AND HEALTH ADMI L AT #811 OR 800-292-8989 EXCAVATION. TURES SHOWN ON THE PLANS RDS. THERE MAY BE ADDITION IS THE CONTRACTOR'S RESPON PORT, AND TO AVOID DAMAGE G OR EXPLORATORY EXCAVATION TION OF EXISTING FACILITIES. I CONTRACTOR'S EXPENSE TO E INDICATED IN THE PLANS, AN RESENTATIVE. IMMEDIATELY UPON DISCOVERY DO NOT SCALE DRAWINGS – U TIONAL PURPOSES ONLY. CON TITIES, AND SHALL PROVIDE A	PECIFICATIONS, THE CITY OF CEDAR FALLS IOWA STATEWIDE URBAN DESIGN AND EN VARYING SPECIFICATIONS, THE MOST ED COPY OF THE PLANS, STANDARDS, AND OWNER. THE CONTRACTOR SHALL NOT PROVAL FROM THE OWNER, ENGINEER, AND PROVAL FROM THE OWNER, ENGINEER, AND PROJECT. THIS SHALL INCLUDE THE , AND THE GENERAL PUBLIC. ALL JOB NS AND CODES, AND ENSURE COMPLIANCE INISTRATION (OSHA) REQUIREMENTS. A MINIMUM OF 48 HOURS (EXCLUDING ARE APPROXIMATE AND HAVE BEEN IAL UTILITIES PRESENT, THE EXISTENCE, E THERETO. THE CONTRACTOR SHALL ONS NECESSARY TO LOCATE EXISTING I TO PERMIT REVISIONS TO PLANS IF DAMAGE TO UTILITIES AND STRUCTURES THE SATISFACTION OF THE GOVERNING ND SHALL BE SUBJECT TO INSPECTION AND I OF ANY ERRORS OR INCONSISTENCIES USE ONLY DIMENSIONS PROVIDED ON THESE ITRACTOR AND SUBCONTRACTORS SHALL ALL WORK AND MATERIALS NECESSARY TO
JDD99-A \4U-Design \AutoCAD \Preliminary Plans \Dneets \GNCV \C_11L01 XREFS: C_PTBLK_A2105599	1.         2.         3.         4.         5.         6.         7.         8.	ALL WORK SHALL CONF ALL WORK AND CONST STANDARD SPECIFICATI SPECIFICATIONS (SUDAS STRINGENT SHALL APP THE CONTRACTOR SHA SPECIFICATIONS AS AP CHANGE OR DEVIATE F GOVERNING AGENCY. THE CONTRACTOR SHA SAFETY OF HIS OWN P SITE SAFETY SHALL CO INCLUDING, BUT NOT L THE CONTRACTOR SHA WEEKENDS AND HOLIDA THE LOCATIONS OF EXI SHOWN FROM AVAILABI WHICH IS NOT PRESEN EXACT LOCATION/SIZE, INCLUDE, AT NO ADDIT UTILITIES. UTILITIES SF REVISIONS ARE NECESS SHALL BE REPAIRED B AGENCY AND/OR THE ALL MATERIALS SHALL APPROVAL BY THE OW THE CONTRACTOR SHA SHOWN IN THE PLANS PLANS. ALL ESTIMATES OF QUA BE RESPONSIBLE FOR CONSTRUCT THE PROJE CONTRACTOR SHALL PI THAT ARE OUTSIDE TH	RUCTION SHALL BE IN ACCO ONS, PLANS AND DETAILS S S), LATEST EDITION. IN THE LY. LL HAVE IN HIS POSSESSION PROVED BY THE APPROPRIA ROM THESE PLANS WITHOUT LL BE RESPONSIBLE FOR AL PERSONNEL, SUBCONTRACTOR DMPLY WITH ALL LOCAL, STA IMITED TO, THE OCCUPATION LL CONTACT IOWA ONE-CAL AYS) IN ADVANCE OF ANY E ISTING UTILITIES AND STRUC LE SURVEYS AND/OR RECOR TLY KNOWN OR SHOWN. IT ADEQUATELY PROTECT/SUP IONAL COST, ANY POTHOLIN HALL BE LOCATED SUFFICIEN SARY DUE TO ACTUAL LOCA Y THE CONTRACTOR AT THE UTILITY OWNER. BE NEW UNLESS OTHERWISE NER OR THE OWNER'S REPR LL CONTACT THE ENGINEER AND/OR SPECIFICATIONS. IN ANTITIES ARE FOR INFORMATION DETERMINING ACTUAL QUANTION ECT IN ITS ENTIRETY. ROTECT ALL EXISTING IMPRO E LIMITS OF THE PROPOSED	DRDANCE WITH THE PROJECT S SHOWN HEREIN, AND THE 2020 E CASE OF A CONFLICT BETWE AT ALL TIMES ONE (1) SIGNE ATE GOVERNING AGENCY AND C FIRST OBTAINING WRITTEN AP L JOB SITE SAFETY ON THE P RS, ALL VISITORS TO THE SITE, ATE, AND FEDERAL REGULATION IAL SAFETY AND HEALTH ADMI L AT #811 OR 800-292-8989 EXCAVATION. TURES SHOWN ON THE PLANS RDS. THERE MAY BE ADDITION IS THE CONTRACTOR'S RESPON PPORT, AND TO AVOID DAMAGE G OR EXPLORATORY EXCAVATION TION OF EXISTING FACILITIES. I CONTRACTOR'S EXPENSE TO E INDICATED IN THE PLANS, AN RESENTATIVE. IMMEDIATELY UPON DISCOVERY DO NOT SCALE DRAWINGS – U TIONAL PURPOSES ONLY. CON TITIES, AND SHALL PROVIDE A DVEMENTS NOT DESIGNATED FOI CONSTRUCTION. CONTRACTOR	PECIFICATIONS, THE CITY OF CEDAR FALLS IOWA STATEWIDE URBAN DESIGN AND EN VARYING SPECIFICATIONS, THE MOST ED COPY OF THE PLANS, STANDARDS, AND OWNER. THE CONTRACTOR SHALL NOT PROVAL FROM THE OWNER, ENGINEER, AND PROVAL FROM THE OWNER, ENGINEER, AND ROJECT. THIS SHALL INCLUDE THE , AND THE GENERAL PUBLIC. ALL JOB NS AND CODES, AND ENSURE COMPLIANCE INISTRATION (OSHA) REQUIREMENTS. A MINIMUM OF 48 HOURS (EXCLUDING ARE APPROXIMATE AND HAVE BEEN IAL UTILITIES PRESENT, THE EXISTENCE OF NSIBILITY TO DETERMINE THEIR EXISTENCE, E THERETO. THE CONTRACTOR SHALL ONS NECESSARY TO LOCATE EXISTING I TO PERMIT REVISIONS TO PLANS IF DAMAGE TO UTILITIES AND STRUCTURES THE SATISFACTION OF THE GOVERNING ND SHALL BE SUBJECT TO INSPECTION AND Y OF ANY ERRORS OR INCONSISTENCIES USE ONLY DIMENSIONS PROVIDED ON THESE ITRACTOR AND SUBCONTRACTORS SHALL ALL WORK AND MATERIALS NECESSARY TO R REMOVAL AND THOSE IMPROVEMENTS R SHALL TAKE CARE TO AVOID DAMAGE
001-06000/021-00099-A\40-Design\autoCAD\Preliminary Plans\Sheets\GNCV\C_11L01 22 1:48pm XREFS: C_PTBLK_A2105599	1.         2.         3.         4.         5.         6.         7.         8.         9.	ALL WORK SHALL CONF ALL WORK AND CONST STANDARD SPECIFICATI SPECIFICATIONS (SUDAS STRINGENT SHALL APP THE CONTRACTOR SHA SPECIFICATIONS AS AP CHANGE OR DEVIATE F GOVERNING AGENCY. THE CONTRACTOR SHA SAFETY OF HIS OWN P SITE SAFETY SHALL CO INCLUDING, BUT NOT L THE CONTRACTOR SHA WEEKENDS AND HOLIDA THE LOCATIONS OF EXI SHOWN FROM AVAILABI WHICH IS NOT PRESEN EXACT LOCATION/SIZE, INCLUDE, AT NO ADDIT UTILITIES. UTILITIES SH REVISIONS ARE NECESS SHALL BE REPAIRED B AGENCY AND/OR THE ALL MATERIALS SHALL APPROVAL BY THE OW THE CONTRACTOR SHA SHOWN IN THE PLANS PLANS. ALL ESTIMATES OF QUA BE RESPONSIBLE FOR CONSTRUCT THE PROJE CONTRACTOR SHALL PI THAT ARE OUTSIDE TH THERETO AND SHALL F REQUIRED TO PROTECT	RUCTION SHALL BE IN ACCO ONS, PLANS AND DETAILS S S), LATEST EDITION. IN THE LY. LL HAVE IN HIS POSSESSION PROVED BY THE APPROPRIA ROM THESE PLANS WITHOUT LL BE RESPONSIBLE FOR AL PERSONNEL, SUBCONTRACTOR OMPLY WITH ALL LOCAL, STA IMITED TO, THE OCCUPATION LL CONTACT IOWA ONE-CAL AYS) IN ADVANCE OF ANY E ISTING UTILITIES AND STRUC LE SURVEYS AND/OR RECOR TLY KNOWN OR SHOWN. IT ADEQUATELY PROTECT/SUF IONAL COST, ANY POTHOLIN HALL BE LOCATED SUFFICIEN SARY DUE TO ACTUAL LOCA Y THE CONTRACTOR AT THE UTILITY OWNER. BE NEW UNLESS OTHERWISE NER OR THE OWNER'S REPR LL CONTACT THE ENGINEER AND/OR SPECIFICATIONS. I ANTITIES ARE FOR INFORMAT DETERMINING ACTUAL QUANT ECT IN ITS ENTIRETY. ROTECT ALL EXISTING IMPRO E LIMITS OF THE PROPOSED PROVIDE TEMPORARY FENCIN TEXTSTING IMPROVEMENTS.	DRDANCE WITH THE PROJECT S SHOWN HEREIN, AND THE 2020 E CASE OF A CONFLICT BETWE AT ALL TIMES ONE (1) SIGNE ATE GOVERNING AGENCY AND C FIRST OBTAINING WRITTEN AP L JOB SITE SAFETY ON THE P RS, ALL VISITORS TO THE SITE, ATE, AND FEDERAL REGULATION VAL SAFETY AND HEALTH ADMI L AT #811 OR 800-292-8989 CCAVATION. TURES SHOWN ON THE PLANS RDS. THERE MAY BE ADDITION IS THE CONTRACTOR'S RESPON PORT, AND TO AVOID DAMAGE G OR EXPLORATORY EXCAVATION TION OF EXISTING FACILITIES. I CONTRACTOR'S EXPENSE TO E INDICATED IN THE PLANS, AN RESENTATIVE. IMMEDIATELY UPON DISCOVERY DO NOT SCALE DRAWINGS – U TIONAL PURPOSES ONLY. CON TIONAL PURPOSES ONLY. CON	PECIFICATIONS, THE CITY OF CEDAR FALLS IOWA STATEWIDE URBAN DESIGN AND EN VARYING SPECIFICATIONS, THE MOST ED COPY OF THE PLANS, STANDARDS, AND OWNER. THE CONTRACTOR SHALL NOT PROVAL FROM THE OWNER, ENGINEER, AND PROVAL FROM THE OWNER, ENGINEER, AND ROJECT. THIS SHALL INCLUDE THE , AND THE GENERAL PUBLIC. ALL JOB NS AND CODES, AND ENSURE COMPLIANCE INISTRATION (OSHA) REQUIREMENTS. A MINIMUM OF 48 HOURS (EXCLUDING ARE APPROXIMATE AND HAVE BEEN IAL UTILITIES PRESENT, THE EXISTENCE OF NSIBILITY TO DETERMINE THEIR EXISTENCE, E THERETO. THE CONTRACTOR SHALL ONS NECESSARY TO LOCATE EXISTING I TO PERMIT REVISIONS TO PLANS IF DAMAGE TO UTILITIES AND STRUCTURES THE SATISFACTION OF THE GOVERNING ND SHALL BE SUBJECT TO INSPECTION AND Y OF ANY ERRORS OR INCONSISTENCIES USE ONLY DIMENSIONS PROVIDED ON THESE ITRACTOR AND SUBCONTRACTORS SHALL ALL WORK AND MATERIALS NECESSARY TO R REMOVAL AND THOSE IMPROVEMENTS
001-06000 \021-00099-A \40-Design \autocAD \Preliminary Plans \Sneets \GNCV \C_11L01 22 1:48pm XREFS: C_PTBLK_A2105599	1.         2.         3.         4.         5.         6.         7.         8.         9.	ALL WORK SHALL CONF ALL WORK AND CONST STANDARD SPECIFICATI SPECIFICATIONS (SUDAS STRINGENT SHALL APP THE CONTRACTOR SHA SPECIFICATIONS AS AP CHANGE OR DEVIATE F GOVERNING AGENCY. THE CONTRACTOR SHA SAFETY OF HIS OWN P SITE SAFETY SHALL CO INCLUDING, BUT NOT L THE CONTRACTOR SHA WEEKENDS AND HOLIDA THE LOCATIONS OF EXI SHOWN FROM AVAILABI WHICH IS NOT PRESENT EXACT LOCATION/SIZE, INCLUDE, AT NO ADDIT UTILITIES. UTILITIES SF REVISIONS ARE NECESS SHALL BE REPAIRED B AGENCY AND/OR THE ALL MATERIALS SHALL APPROVAL BY THE OW THE CONTRACTOR SHA SHOWN IN THE PLANS PLANS. ALL ESTIMATES OF QUA BE RESPONSIBLE FOR CONSTRUCT THE PROJE CONTRACTOR SHALL PF THAT ARE OUTSIDE TH THERETO AND SHALL F REQUIRED TO PROTECT REPLACED TO EQUAL O ALL GRADING AND CON	RUCTION SHALL BE IN ACCO ONS, PLANS AND DETAILS S S), LATEST EDITION. IN THE LY. LL HAVE IN HIS POSSESSION PROVED BY THE APPROPRIA ROM THESE PLANS WITHOUT LL BE RESPONSIBLE FOR AL PERSONNEL, SUBCONTRACTOR DMPLY WITH ALL LOCAL, STA IMITED TO, THE OCCUPATION LL CONTACT IOWA ONE-CAL AYS) IN ADVANCE OF ANY E ISTING UTILITIES AND STRUC LE SURVEYS AND/OR RECOR TLY KNOWN OR SHOWN. IT ADEQUATELY PROTECT/SUP IONAL COST, ANY POTHOLIN HALL BE LOCATED SUFFICIEN SARY DUE TO ACTUAL LOCA Y THE CONTRACTOR AT THE UTILITY OWNER. BE NEW UNLESS OTHERWISE NER OR THE OWNER'S REPR LL CONTACT THE ENGINEER AND/OR SPECIFICATIONS. IN ANTITIES ARE FOR INFORMATION DETERMINING ACTUAL QUANT ECT IN ITS ENTIRETY. ROTECT ALL EXISTING IMPRO E LIMITS OF THE PROPOSED PROVIDE TEMPORARY FENCIN CXISTING IMPROVEMENTS. OR BETTER CONDITION AT THIS INTRUCTION ACTIVITIES SHALL	DRDANCE WITH THE PROJECT S SHOWN HEREIN, AND THE 2020 E CASE OF A CONFLICT BETWE N AT ALL TIMES ONE (1) SIGNE ATE GOVERNING AGENCY AND C FIRST OBTAINING WRITTEN AP L JOB SITE SAFETY ON THE P RS, ALL VISITORS TO THE SITE, ATE, AND FEDERAL REGULATION VAL SAFETY AND HEALTH ADMI L AT #811 OR 800-292-8989 EXCAVATION. TURES SHOWN ON THE PLANS RDS. THERE MAY BE ADDITION IS THE CONTRACTOR'S RESPON PPORT, AND TO AVOID DAMAGE G OR EXPLORATORY EXCAVATION TION OF EXISTING FACILITIES. I CONTRACTOR'S EXPENSE TO E INDICATED IN THE PLANS, AN RESENTATIVE. IMMEDIATELY UPON DISCOVERY DO NOT SCALE DRAWINGS – U TIONAL PURPOSES ONLY. CON TITIES, AND SHALL PROVIDE A OVEMENTS NOT DESIGNATED FOU CONSTRUCTION. CONTRACTOF IG, BARRICADES, SUPPORTS, RE DAMAGE TO EXISTING IMPROVE HE CONTRACTOR'S EXPENSE. L BE CONFINED TO THE OWNE	PECIFICATIONS, THE CITY OF CEDAR FALLS IOWA STATEWIDE URBAN DESIGN AND EN VARYING SPECIFICATIONS, THE MOST ED COPY OF THE PLANS, STANDARDS, AND OWNER. THE CONTRACTOR SHALL NOT PROVAL FROM THE OWNER, ENGINEER, AND PROVAL FROM THE OWNER, ENGINEER, AND PROJECT. THIS SHALL INCLUDE THE , AND THE GENERAL PUBLIC. ALL JOB NS AND CODES, AND ENSURE COMPLIANCE INISTRATION (OSHA) REQUIREMENTS. A MINIMUM OF 48 HOURS (EXCLUDING ARE APPROXIMATE AND HAVE BEEN IAL UTILITIES PRESENT, THE EXISTENCE OF NSIBILITY TO DETERMINE THEIR EXISTENCE, E THERETO. THE CONTRACTOR SHALL ONS NECESSARY TO LOCATE EXISTING A TO PERMIT REVISIONS TO PLANS IF DAMAGE TO UTILITIES AND STRUCTURES THE SATISFACTION OF THE GOVERNING ND SHALL BE SUBJECT TO INSPECTION AND Y OF ANY ERRORS OR INCONSISTENCIES USE ONLY DIMENSIONS PROVIDED ON THESE ITRACTOR AND SUBCONTRACTORS SHALL ALL WORK AND MATERIALS NECESSARY TO R REMOVAL AND THOSE IMPROVEMENTS R SHALL TAKE CARE TO AVOID DAMAGE ESTRAINTS, AND /OR BRACING WHERE
JZI VUDDUI-UBUUU VUZI-UDDBY-A V4U-DESIGN VAUTOCAU VPREIIMINARY PIANS VDNEETS VGNCV VC_I ILUI 20, 2022 1:48pm XREFS: C_PTBLK_A2105599	1.         2.         3.         4.         5.         6.         7.         8.         9.         10.	ALL WORK SHALL CONF ALL WORK AND CONST STANDARD SPECIFICATI SPECIFICATIONS (SUDAS STRINGENT SHALL APP THE CONTRACTOR SHA SPECIFICATIONS AS AP CHANGE OR DEVIATE F GOVERNING AGENCY. THE CONTRACTOR SHA SAFETY OF HIS OWN P SITE SAFETY SHALL CO INCLUDING, BUT NOT L THE CONTRACTOR SHA WEEKENDS AND HOLIDA THE LOCATIONS OF EXI SHOWN FROM AVAILABI WHICH IS NOT PRESEN EXACT LOCATION/SIZE, INCLUDE, AT NO ADDIT UTILITIES. UTILITIES SH REVISIONS ARE NECESS SHALL BE REPAIRED B AGENCY AND/OR THE ALL MATERIALS SHALL APPROVAL BY THE OW THE CONTRACTOR SHA SHOWN IN THE PLANS PLANS. ALL ESTIMATES OF QUA BE RESPONSIBLE FOR CONSTRUCT THE PROJE CONTRACTOR SHALL PI THAT ARE OUTSIDE TH THERETO AND SHALL PI THAT ARE OUTSIDE TH	RUCTION SHALL BE IN ACCO ONS, PLANS AND DETAILS S S), LATEST EDITION. IN THE LY. LL HAVE IN HIS POSSESSION PROVED BY THE APPROPRIA ROM THESE PLANS WITHOUT LL BE RESPONSIBLE FOR AL PERSONNEL, SUBCONTRACTOR DMPLY WITH ALL LOCAL, STA IMITED TO, THE OCCUPATION LL CONTACT IOWA ONE-CAL AYS) IN ADVANCE OF ANY E ISTING UTILITIES AND STRUC LE SURVEYS AND/OR RECOR TLY KNOWN OR SHOWN. IT ADEQUATELY PROTECT/SUF IONAL COST, ANY POTHOLIN HALL BE LOCATED SUFFICIEN SARY DUE TO ACTUAL LOCA Y THE CONTRACTOR AT THE UTILITY OWNER. BE NEW UNLESS OTHERWISE NER OR THE OWNER'S REPR LL CONTACT THE ENGINEER AND/OR SPECIFICATIONS. IN ANTITIES ARE FOR INFORMATION DETERMINING ACTUAL QUANTE ET IN ITS ENTIRETY. ROTECT ALL EXISTING IMPRO E LIMITS OF THE PROPOSED PROVIDE TEMPORARY FENCIN SARD TEMPORARY CONSTRUCTION ACTIVITIES SHALL S, AND TEMPORARY CONSTRUCTION LL BE RESPONSIBLE FOR OE	DRDANCE WITH THE PROJECT S SHOWN HEREIN, AND THE 2020 E CASE OF A CONFLICT BETWE N AT ALL TIMES ONE (1) SIGNE ATE GOVERNING AGENCY AND C T FIRST OBTAINING WRITTEN AP L JOB SITE SAFETY ON THE P RS, ALL VISITORS TO THE SITE, ATE, AND FEDERAL REGULATION IAL SAFETY AND HEALTH ADMI L AT #811 OR 800–292–8989 XCAVATION. TURES SHOWN ON THE PLANS RDS. THERE MAY BE ADDITION IS THE CONTRACTOR'S RESPON PPORT, AND TO AVOID DAMAGE G OR EXPLORATORY EXCAVATION TION OF EXISTING FACILITIES. I CONTRACTOR'S EXPENSE TO E INDICATED IN THE PLANS, AN RESENTATIVE. IMMEDIATELY UPON DISCOVERY DO NOT SCALE DRAWINGS – U TIONAL PURPOSES ONLY. CON TITIES, AND SHALL PROVIDE A DVEMENTS NOT DESIGNATED FOI CONSTRUCTION. CONTRACTOR IG, BARRICADES, SUPPORTS, RE DAMAGE TO EXISTING IMPROVE HE CONTRACTOR'S EXPENSE. L BE CONFINED TO THE OWNER RUCTION EASEMENTS. BTAINING ALL PERMITS NOT OB	PECIFICATIONS, THE CITY OF CEDAR FALLS IOWA STATEWIDE URBAN DESIGN AND EN VARYING SPECIFICATIONS, THE MOST ED COPY OF THE PLANS, STANDARDS, AND OWNER. THE CONTRACTOR SHALL NOT PROVAL FROM THE OWNER, ENGINEER, AND PROJECT. THIS SHALL INCLUDE THE , AND THE GENERAL PUBLIC. ALL JOB NS AND CODES, AND ENSURE COMPLIANCE INISTRATION (OSHA) REQUIREMENTS. A MINIMUM OF 48 HOURS (EXCLUDING ARE APPROXIMATE AND HAVE BEEN IAL UTILITIES PRESENT, THE EXISTENCE OF NSIBILITY TO DETERMINE THEIR EXISTENCE, E THERETO. THE CONTRACTOR SHALL ONS NECESSARY TO LOCATE EXISTING IN TO PERMIT REVISIONS TO PLANS IF DAMAGE TO UTILITIES AND STRUCTURES THE SATISFACTION OF THE GOVERNING ND SHALL BE SUBJECT TO INSPECTION AND IN OF ANY ERRORS OR INCONSISTENCIES USE ONLY DIMENSIONS PROVIDED ON THESE ITRACTOR AND SUBCONTRACTORS SHALL ALL WORK AND MATERIALS NECESSARY TO R REMOVAL AND THOSE IMPROVEMENTS R SHALL TAKE CARE TO AVOID DAMAGE ESTRAINTS, AND /OR BRACING WHERE EMENTS SHALL BE REPAIRED AND/OR R'S PROPERTY, PUBLIC RIGHT-OF-WAY, TAINED BY THE OWNER OR OWNER'S
A \4U-Design \AutoCAU \Preliminary Plans \Sheets \GNCV \C_I   IL01 C_PTBLK_A2105599	1.         2.         3.         4.         5.         6.         7.         8.         9.         10.         11.         12.	ALL WORK SHALL CONF ALL WORK AND CONST STANDARD SPECIFICATI SPECIFICATIONS (SUDAS STRINGENT SHALL APP THE CONTRACTOR SHA SPECIFICATIONS AS AP CHANGE OR DEVIATE F GOVERNING AGENCY. THE CONTRACTOR SHA SAFETY OF HIS OWN P SITE SAFETY SHALL CO INCLUDING, BUT NOT L THE CONTRACTOR SHA WEEKENDS AND HOLIDA THE LOCATIONS OF EXI SHOWN FROM AVAILABI WHICH IS NOT PRESENT EXACT LOCATION/SIZE, INCLUDE, AT NO ADDIT UTILITIES. UTILITIES SF REVISIONS ARE NECESS SHALL BE REPAIRED B AGENCY AND/OR THE ALL MATERIALS SHALL APPROVAL BY THE OW THE CONTRACTOR SHA SHOWN IN THE PLANS PLANS. ALL ESTIMATES OF QUA BE RESPONSIBLE FOR CONSTRUCT THE PROJE CONTRACTOR SHALL PF THAT ARE OUTSIDE TH THERETO AND SHALL F REQUIRED TO PROTECT REPLACED TO EQUAL O ALL GRADING AND CON PERMANENT EASEMENT THE CONTRACTOR SHA REPRESENTATIVES, AND THE CONTRACTOR SHA	RUCTION SHALL BE IN ACCO ONS, PLANS AND DETAILS S S), LATEST EDITION. IN THE LY. LL HAVE IN HIS POSSESSION PROVED BY THE APPROPRIA ROM THESE PLANS WITHOUT LL BE RESPONSIBLE FOR AL PERSONNEL, SUBCONTRACTOR DMPLY WITH ALL LOCAL, STA IMITED TO, THE OCCUPATION LL CONTACT IOWA ONE-CAL AYS) IN ADVANCE OF ANY E ISTING UTILITIES AND STRUC LE SURVEYS AND/OR RECOR TLY KNOWN OR SHOWN. IT ADEQUATELY PROTECT/SUP IONAL COST, ANY POTHOLIN HALL BE LOCATED SUFFICIEN SARY DUE TO ACTUAL LOCA Y THE CONTRACTOR AT THE UTILITY OWNER. BE NEW UNLESS OTHERWISE NER OR THE OWNER'S REPR LL CONTACT THE ENGINEER AND/OR SPECIFICATIONS. I ANTITIES ARE FOR INFORMATION DETERMINING ACTUAL QUANT ECT IN ITS ENTIRETY. ROTECT ALL EXISTING IMPRO E LIMITS OF THE PROPOSED PROVIDE TEMPORARY FENCIN CONTACT THE PROPOSED PROVIDE TEMPORARY FENCIN SAND TEMPORARY FENCIN CONTRUCTION ACTIVITIES SHAL S, AND TEMPORARY CONSTRUCTION ACTIV	DRDANCE WITH THE PROJECT S SHOWN HEREIN, AND THE 2020 E CASE OF A CONFLICT BETWEIN AT ALL TIMES ONE (1) SIGNE ATE GOVERNING AGENCY AND C FIRST OBTAINING WRITTEN AP L JOB SITE SAFETY ON THE P RS, ALL VISITORS TO THE SITE, ATE, AND FEDERAL REGULATION VAL SAFETY AND HEALTH ADMI L AT #811 OR 800–292–8989 EXCAVATION. TURES SHOWN ON THE PLANS RDS. THERE MAY BE ADDITION IS THE CONTRACTOR'S RESPON PORT, AND TO AVOID DAMAGE G OR EXPLORATORY EXCAVATION TION OF EXISTING FACILITIES. I E CONTRACTOR'S EXPENSE TO E INDICATED IN THE PLANS, AN RESENTATIVE. IMMEDIATELY UPON DISCOVERY DO NOT SCALE DRAWINGS – U TIONAL PURPOSES ONLY. CON TITIES, AND SHALL PROVIDE A OVEMENTS NOT DESIGNATED FOI CONSTRUCTION. CONTRACTOR IG, BARRICADES, SUPPORTS, RE DAMAGE TO EXISTING IMPROVE HE CONTRACTOR'S EXPENSE. L BE CONFINED TO THE OWNER RUCTION EASEMENTS. BAMAGE TO EXISTING IMPROVE HE CONTRACTOR'S EXPENSE. L BE CONFINED TO THE OWNER RUCTION EASEMENTS. BTAINING ALL PERMITS NOT OB IED BY THE CONSTRUCTION CO DIFYING THE APPROPRIATE GO	PECIFICATIONS, THE CITY OF CEDAR FALLS IOWA STATEWIDE URBAN DESIGN AND EN VARYING SPECIFICATIONS, THE MOST ED COPY OF THE PLANS, STANDARDS, AND OWNER. THE CONTRACTOR SHALL NOT PROVAL FROM THE OWNER, ENGINEER, AND PROJECT. THIS SHALL INCLUDE THE , AND THE GENERAL PUBLIC. ALL JOB NS AND CODES, AND ENSURE COMPLIANCE INISTRATION (OSHA) REQUIREMENTS. A MINIMUM OF 48 HOURS (EXCLUDING ARE APPROXIMATE AND HAVE BEEN IAL UTILITIES PRESENT, THE EXISTENCE OF NSIBILITY TO DETERMINE THEIR EXISTENCE, E THERETO. THE CONTRACTOR SHALL ONS NECESSARY TO LOCATE EXISTING IN TO PERMIT REVISIONS TO PLANS IF DAMAGE TO UTILITIES AND STRUCTURES THE SATISFACTION OF THE GOVERNING ND SHALL BE SUBJECT TO INSPECTION AND IN OF ANY ERRORS OR INCONSISTENCIES USE ONLY DIMENSIONS PROVIDED ON THESE ITRACTOR AND SUBCONTRACTORS SHALL ALL WORK AND MATERIALS NECESSARY TO R REMOVAL AND THOSE IMPROVEMENTS R SHALL TAKE CARE TO AVOID DAMAGE ESTRAINTS, AND /OR BRACING WHERE EMENTS SHALL BE REPAIRED AND/OR R'S PROPERTY, PUBLIC RIGHT-OF-WAY, TAINED BY THE OWNER OR OWNER'S

14. THE CONTRACTOR IS RESPONSIBLE FOR ALL SITE SECURITY AND SHALL PROPERLY PROTECT AND BARRICADE THE

# SITE PLAN FOR **VERIDIAN CREDIT UNION** BRANDILYNN BLVD, CEDAR FALLS, BLACK HAWK COUNTY, IOWA



SITE LOCATION MAP SCALE: 1''=500'

CONSTRUCTION SITE UNTIL CONSTRUCTION IS COMPLETE. STORAGE, LOSS DUE TO THEFT, OR VANDALISM OF MATERIALS AND EQUIPMENT (SECURED OR UNSECURED) WILL BE SOLELY AT THE CONTRACTOR'S EXPENSE. 15. TEMPORARY POWER, TELEPHONE, AND WATER FOR THE SITE IS THE CONTRACTOR'S RESPONSIBILITY UNLESS OTHERWISE SPECIFIED.

- 16. CONTRACTOR SHALL REFER TO OTHER DRAWINGS ISSUED BY ARCHITECT, STRUCTURAL, ELECTRICAL, AND MECHANICAL ENGINEERS. ENSURE COORDINATION OF EXACT LOCATION AND DIMENSIONS OF BUILDINGS, EXITS, RAMPS, UTILITY ENTRANCE LOCATIONS AND GRADES AROUND THE BUILDING. IMMEDIATELY NOTIFY ENGINEER AND ARCHITECT OF ANY DISCREPANCIES.
- 17. THE CONTRACTOR SHALL PROVIDE ALL TRAFFIC CONTROL NECESSARY TO COMPLETE THE WORK. ALL TRAFFIC CONTROL DEVICES AND METHODS OF CONTROLLING TRAFFIC THROUGH CONSTRUCTION ZONES SHALL BE IN ACCORDANCE WITH THE LATEST EDITION OF THE MUTCD, AND ALL REVISIONS THERETO INCLUDING LOCAL AND STATE SUPPLEMENTS. ADDITIONAL WORK IN THE RIGHT-OF-WAY OR TRAFFIC CONTROL PERMITS MAY BE NECESSARY AND SHALL BE THE CONTRACTOR'S RESPONSIBILITY.
- 18. IF UNANTICIPATED HAZARDOUS MATERIALS OF ANY KIND ARE ENCOUNTERED IN THE WORK, THE CONTRACTOR SHALL IMMEDIATELY CEASE ALL CONSTRUCTION OPERATIONS AND NOTIFY THE OWNER AND/OR OWNER'S REPRESENTATIVE FOR FURTHER DIRECTION.
- 19. ALL DEBRIS RESULTING FROM CONSTRUCTION AND DEMOLITION SHALL BE HAULED OFF SITE AND DISPOSED OF PROPERLY AND LEGALLY.
- 20. DURING DEMOLITION OPERATIONS, THE CONTRACTOR MUST PROTECT THE PUBLIC AT ALL TIMES USING MEANS OF THEIR CHOICE.
- 21. THE CONTRACTOR SHALL CONTINUOUSLY PROVIDE ADEQUATE STORMWATER MANAGEMENT IN ACCORDANCE WITH THE APPROVED STORMWATER POLLUTION PREVENTION PLAN (SWPPP) AND CONSTRUCTION STORMWATER PERMIT. THE CONTRACTOR(S) MUST ADHERE TO GOOD HOUSEKEEPING BEST MANAGEMENT PRACTICES AT ALL TIMES. GOOD HOUSEKEEPING BEST MANAGEMENT PRACTICES FOCUS ON KEEPING THE WORK SITE CLEAN AND ORDERLY WHILE HANDLING MATERIALS AND WASTE IN A MATER THAT ELIMINATES THE POTENTIAL FOR POLLUTANT RUNOFF.
- 22. IN ORDER TO ATTAIN FINAL CERTIFICATION OF OCCUPANCY APPROVAL, DOCUMENTATION WILL BE REQUIRED FROM THE GENERAL CONTRACTOR VIA THE GRADING CONTRACTOR/SOIL EROSION CONTROL CONTRACTOR/OR THE PROJECT CIVIL ENGINEER THAT THE PROJECT MEETS THE CURRENT TOPSOIL PERSERVATION REQUIREMENTS OF THE IOWA DEPARTMENT OF NATURAL RESOURCES (IDNR).
- 23. AT LEAST ONE WEEK PRIOR TO ANY CONSTRUCTION WITHIN PUBLIC RIGHT R.O.W./EASEMENTS AND/OR ANY CONNECTION TO PUBLIC SEWERS AND STREETS, THE CONTRACTOR SHALL CONTACT THE CITY OF CEDAR FALLS TO SCHEDULE ANY REQUIRED INSPECTIONS. IT IS IMPORTANT TO NOTE CITY APPROVAL OF THIS PLAN IS SUBJECT TO THE APPLICANT OBTAINING ALL NECESSARY EASEMENTS/AGREEMENTS AND APPLICABLE PERMITS.
- 24. ANY CHANGES TO THE PLANS SHALL BE APPROVED IN WRITING BY THE CITY OF CEDAR FALLS. CONTRACTOR IS RESPONSIBLE FOR ANY CHANGES MADE WITHOUT CITY APPROVAL. 25. THE CONTRACTOR SHALL PROTECT STORM SEWERS AND DRAINAGE WAYS FROM ALLOWING CONCRETE SLURRY FROM
- CONCRETE OPERATIONS TO DISCHARGE OFFSITE. 26. APPROVED ACCESS WITHIN 100-FEET OF ALL SIDES OF THE BUILDING SHALL BE PROVIDED AS SOON AS CONSTRUCTION OF THE BUILDING STARTS. THE APPARATUS ROAD SHALL COMPLY WITH THE REQUIREMENTS OF THE ADAPTED IFC SECTION n502.2 AND SHALL EXTEND TO WITHIN 100-FEET OF ALL EXTERIOR WALLS AS MEASURED BY AN APPROVED ROUTE
- AROUND THE EXTERIOR OF THE BUILDING. 27. A LIMITED TRAFFIC IMPACT STUDY IS ANTICIPATED FOR THE PROJECT; A TRAFFIC IMPACT STUDY SHALL BE COMPLETED BY THE DEVELOPERS ENGINEER AND APPROVED BY THE CITY OF CEDAR FALLS BEFORE A VERTICAL BUILDING PERMIT WILL BE ISSUED. IF PUBLIC IMPROVEMENTS ARE REQUIRED FROM THE APPROVED TRAFFIC IMPACT STUDY THEN THE PUBLIC IMPROVEMENTS SHALL BE COMPLETED BY THE DEVELOPER'S CONTRACTOR AND ACCEPTED BY THE CITY OF CEDAR FALLS BEFORE A TCO OR CO IS ISSUED FOR THIS PROJECT.

Sheet List Table										
Sheet Number Sheet Title										
C0.0	COVER SHEET									
C1.0	EXISTING CONDITIONS AND DEMOLITION PLAN									
C2.0	SITE PLAN									
C3.0	GRADING PLAN									
C3.1	GRADING DETAILS									
C4.0	UTILITY PLAN									
C5.0	VEHICLE ACCESS PLAN									
C6.0	EROSION CONTROL PLAN									
C7.0	CONSTRUCTION DETAILS									
L1.0	LANDSCAPE PLAN									
L1.1	LANDSCAPE DETAILS									
PH1	ELECTRICAL PHOTOMETRIC PLAN									

SITE DATA								
PROP	OSED USE	BANK						
PROPOS	ED LOT SIZE	±1.21 ACRES ±52,818 SF						
BUILDI	NG HEIGHT	±18'-8"						
	1 STALL PER 300 SF	OF GROSS FLOOR AREA						
REQUIRED PARKING	TOTAL	13 STALLS						
	ADA	1 STALL						
	STANDARD	30 STALLS						
PROPOSED PARKING	ADA	2 STALLS						
	TOTAL	32 STALLS						
BUILD	ING AREA	3,666 SF						
PAVEMENT/PARK	33,402 SF							
TOTAL IMP	37,068 SF (70.18%)							
TOTAL PE	RVIOUS AREA	15,750 SF (29.82%)						

## **COMPREHENSIVE / ZONING INFORMATION**

ZONING: HWY-1 (HIGHWAY COMMERCIAL)										
COMPREHENSIVE	EXISTING - HWY-1 HIGHWAY COMMERCIAL									
	PROPOSED - HWY-1 HIGHWAY COMMERCIAL									
FRONT YARD SETBACK	20'									
SIDE YARD SETBACK	5'									
REAR YARD SETBACK	20'									

CEDAR FALLS CEDAR FALLS CEDAR FALL COVER SHEET CD02 BRANDIL VNN BLVD CHECKEd pli DITE PLAN CRIDIAN CREDIT UNION BRANDIL VNN BLVD CHECKEd pli DITE PLAN CEDAR FALLS SHEET C0.0 SHEET C0.0 COLON COL	REV. DATE REVISIONS DESCRIPTION	06.10.2022	2 06.20.2022 CITY COMMENTS						REVISIONS
CEDAR FALLS, INCOVER SHEET Gravm ps: Carter of the second	Z R								
approved by: <u>BAF</u> QA/QC by: <u>BAF</u> project no.: <u>0210-05599</u> drawing no.: <u>C_TTL01_A2105599</u> date: <u>06.10.2022</u> <b>SHEET</b> <b>C0.0</b>	drawn	by:		VERIDIAN CREDIT LINION		BRANDILYNN BLVD		RM	IG
C0.0	QA/QC project drawin	by: no.: g no	.: (		_01	A: 06	210	B/ 559 559	<u>\F</u> <u>99</u> 99
						T			12

BRADLEY A. FREEMAN P25470	
	<b>``</b>
	BRADLEY A. FREEMAN P25470

LICENSE NUMBER P25470 MY LICENSE RENEWAL DATE IS DECEMBER 31, 2022 PAGES OR SHEETS COVERED BY THIS SEAL: SHEETS: C0.0 - C7.0

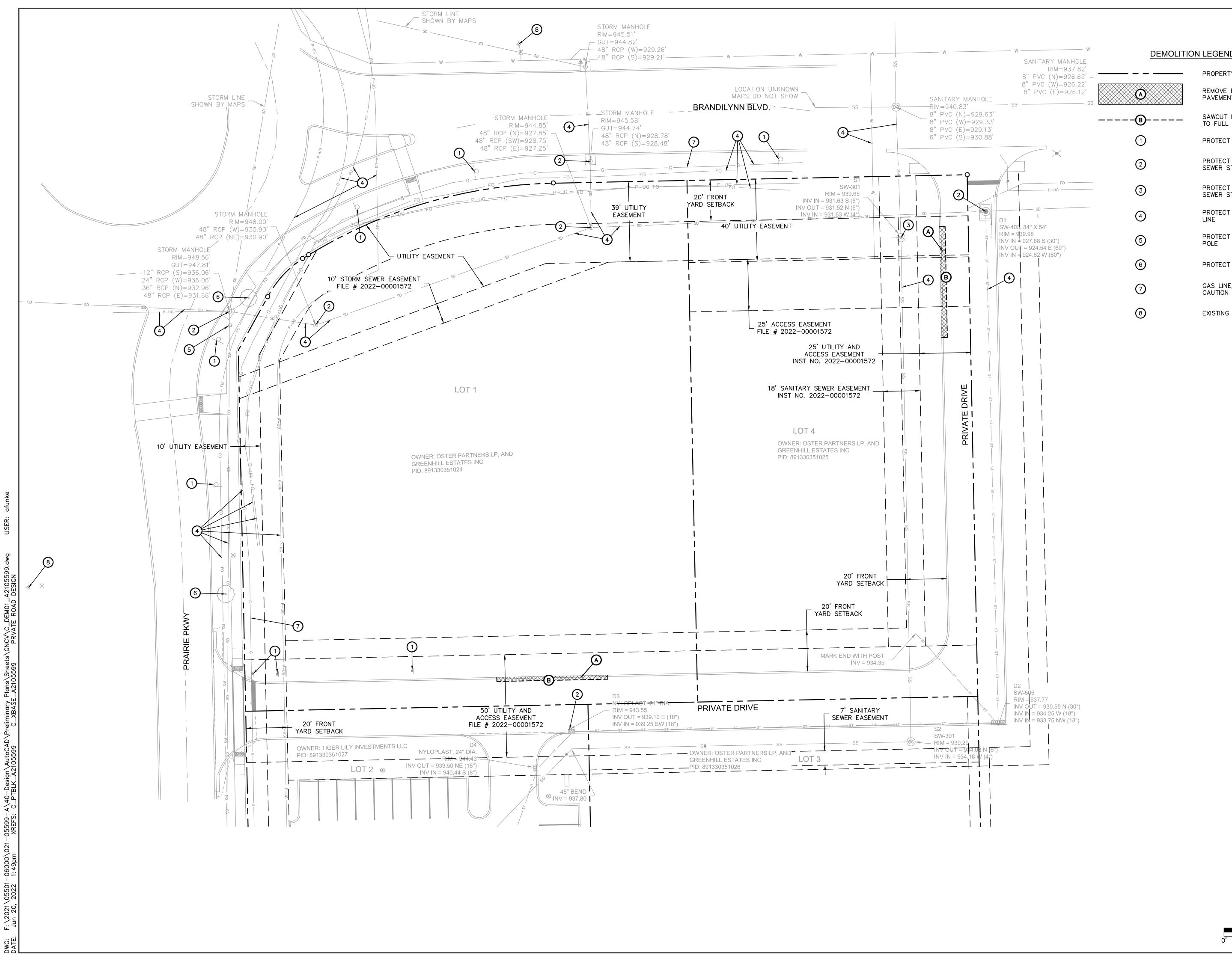
SIGNATURE: BRADLEY A. FREEMAN

HEREBY CERTIFY THAT THIS ENGINEERING DOCUMENT WAS PREPARED BY ME OR

6/27/2022

UNDER MY DIRECT PERSONAL SUPERVISION AND THAT I AM A DULY LICENSED

PROFESSIONAL ENGINEER UNDER THE LAWS OF THE STATE OF IOWA.



## DEMOLITION LEGEND

PROPERTY LINE

REMOVE EXISTING PCC PAVEMENT AND CURB

SAWCUT EXISTING PAVEMENT TO FULL DEPTH

PROTECT EXISTING SIGNAGE

PROTECT EXISTING STORM SEWER STRUCTURE

PROTECT EXISTING SANITARY SEWER STRUCTURE

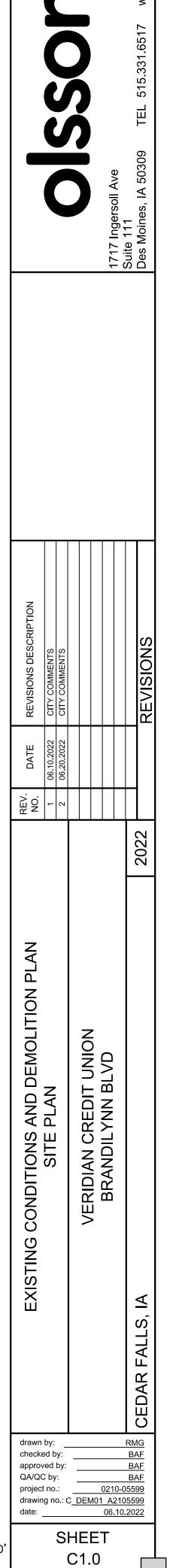
PROTECT EXISTING UTILITY

PROTECT EXISTING LIGHT

PROTECT EXISTING TREE

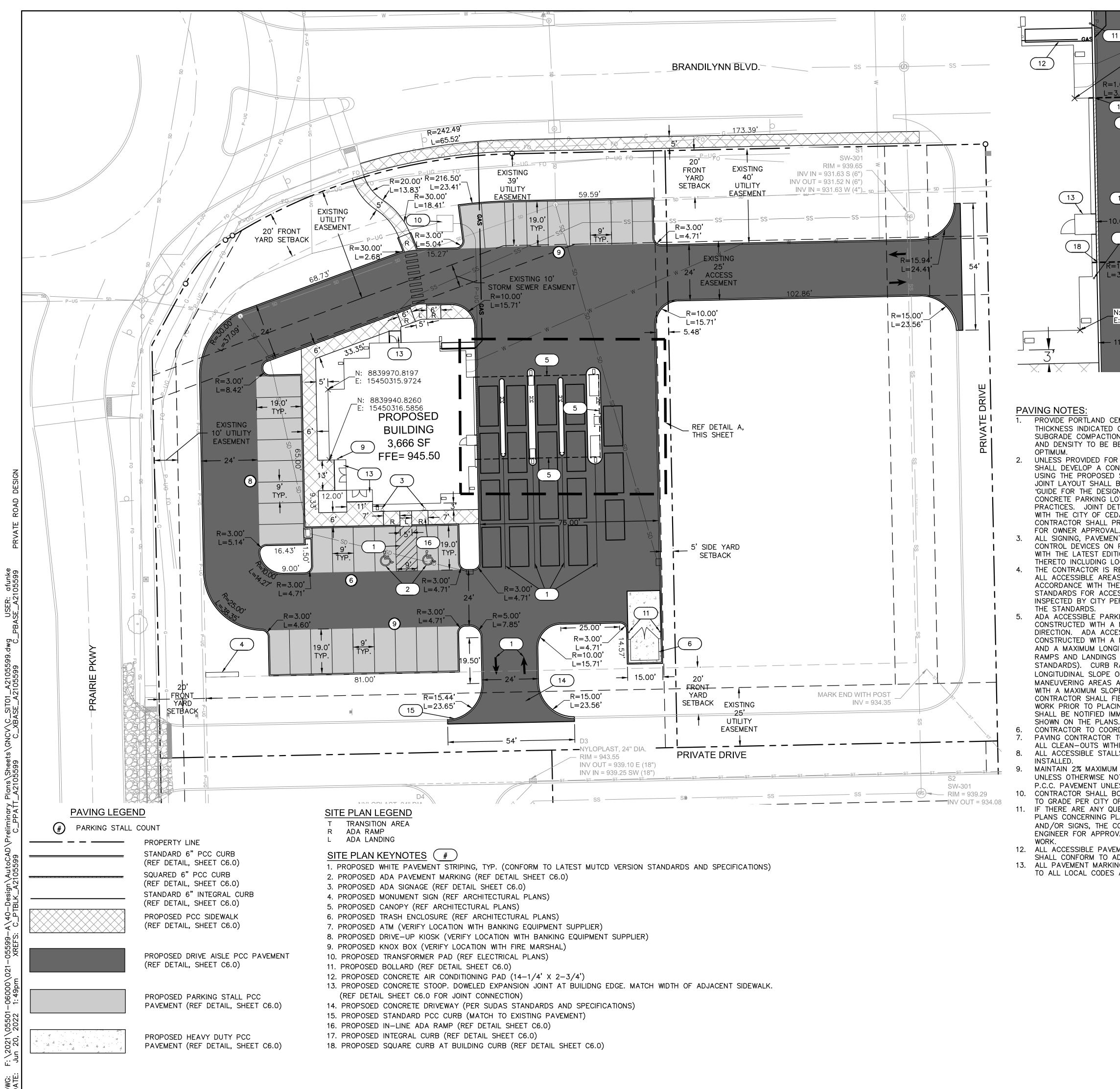
GAS LINE, OPERATE WITH

EXISTING FIRE HYDRANT



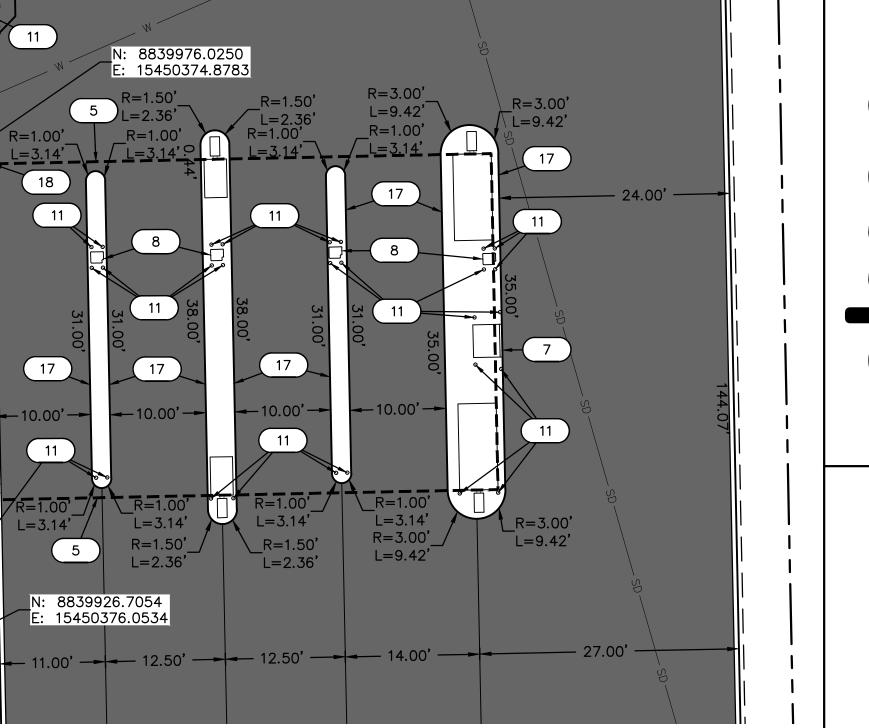
Item 2.

0' 10' 20' SCALE IN FEET



(13

〔18〕



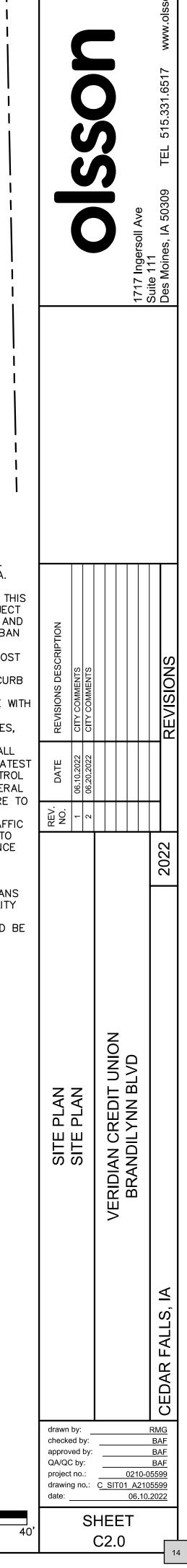
DETAIL A SCALE: 1"=10'

- PROVIDE PORTLAND CEMENT CONCRETE (P.C.C.) AT THICKNESS INDICATED ON PLANS WITH 12-INCH SPECIAL SUBGRADE COMPACTION. ALL EARTHEN SOILS MOISTURE AND DENSITY TO BE BETWEEN OPTIMUM AND +4% OF
- UNLESS PROVIDED FOR IN THE PLANS, CONTRACTOR SHALL DEVELOP A CONCRETE PAVEMENT JOINTING PLAN USING THE PROPOSED SITE PLAN AND SITE CONDITIONS. JOINT LAYOUT SHALL BE IN ACCORDANCE WITH ACI 330R "GUIDE FOR THE DESIGN AND CONSTRUCTION OF
- CONCRETE PARKING LOTS," AND STANDARD CONSTRUCTION 3. PRACTICES. JOINT DETAILS SHALL BE IN ACCORDANCE WITH THE CITY OF CEDAR FALLS SPECIFICATIONS.
- CONTRACTOR SHALL PROVIDE A PAVEMENT JOINTING PLAN ALL SIGNING, PAVEMENT MARKINGS, AND OTHER TRAFFIC
- CONTROL DEVICES ON PROJECT TO BE IN CONFORMANCE WITH THE LATEST EDITION OF MUTCD AND ALL REVISIONS THERETO INCLUDING LOCAL AND STATE SUPPLEMENTS. 4. THE CONTRACTOR IS RESPONSIBLE FOR ENSURING THAT ALL ACCESSIBLE AREAS AND ROUTES ARE BUILT IN ACCORDANCE WITH THE PLANS AND THE "2010 ADA
  - STANDARDS FOR ACCESSIBLE DESIGN". THE SITE MAY BE INSPECTED BY CITY PERSONNEL FOR COMPLIANCE WITH
  - ADA ACCESSIBLE PARKING STALLS AND AISLES SHALL BE CONSTRUCTED WITH A MAXIMUM SLOPE OF 2.00% IN ANY DIRECTION. ADA ACCESSIBLE ROUTES SHALL BE
  - CONSTRUCTED WITH A MAXIMUM CROSS SLOPE OF 2.00% AND A MAXIMUM LONGITUDINAL SLOPE OF 5.00% (UNLESS RAMPS AND LANDINGS ARE PROVIDED PER ADA
  - STANDARDS). CURB RAMPS SHALL HAVE A MAXIMUM LONGITUDINAL SLOPE OF 8.33% (12:1). ACCESSIBLE MANEUVERING AREAS AT DOORS SHALL BE CONSTRUCTED WITH A MAXIMUM SLOPE OF 2.00% IN ANY DIRECTION. CONTRACTOR SHALL FIELD VERIFY ADA GRADES AND FORM
  - WORK PRIOR TO PLACING ANY CONCRETE. ENGINEER SHALL BE NOTIFIED IMMEDIATELY OF ANY DISCREPANCY CONTRACTOR TO COORDINATE ALL PAVEMENT TESTING.
  - PAVING CONTRACTOR TO PLACE TRAFFIC RATED CAPS ON ALL CLEAN-OUTS WITHIN PAVED AREAS. ALL ACCESSIBLE STALLS TO BE PAINTED AND SIGNS
  - MAINTAIN 2% MAXIMUM CROSS SLOPE ON SIDEWALKS UNLESS OTHERWISE NOTED. ALL SIDEWALKS TO BE 4"
- P.C.C. PAVEMENT UNLESS OTHERWISE NOTED. CONTRACTOR SHALL BOX OUT AND ADJUST UTILITY RIMS TO GRADE PER CITY OF CEDAR FALLS SPECIFICATIONS. 11. IF THERE ARE ANY QUESTIONS OR DISCREPANCIES IN THE PLANS CONCERNING PLACEMENT OF PAVEMENT MARKING AND/OR SIGNS, THE CONTRACTOR SHALL CONTACT THE ENGINEER FOR APPROVAL BEFORE PROCEEDING WITH
- 12. ALL ACCESSIBLE PAVEMENT MARKINGS AND SIGNAGE SHALL CONFORM TO ADA GUIDELINES. 13. ALL PAVEMENT MARKING AND SIGNAGE SHALL CONFORM TO ALL LOCAL CODES AND ORDINANCES.

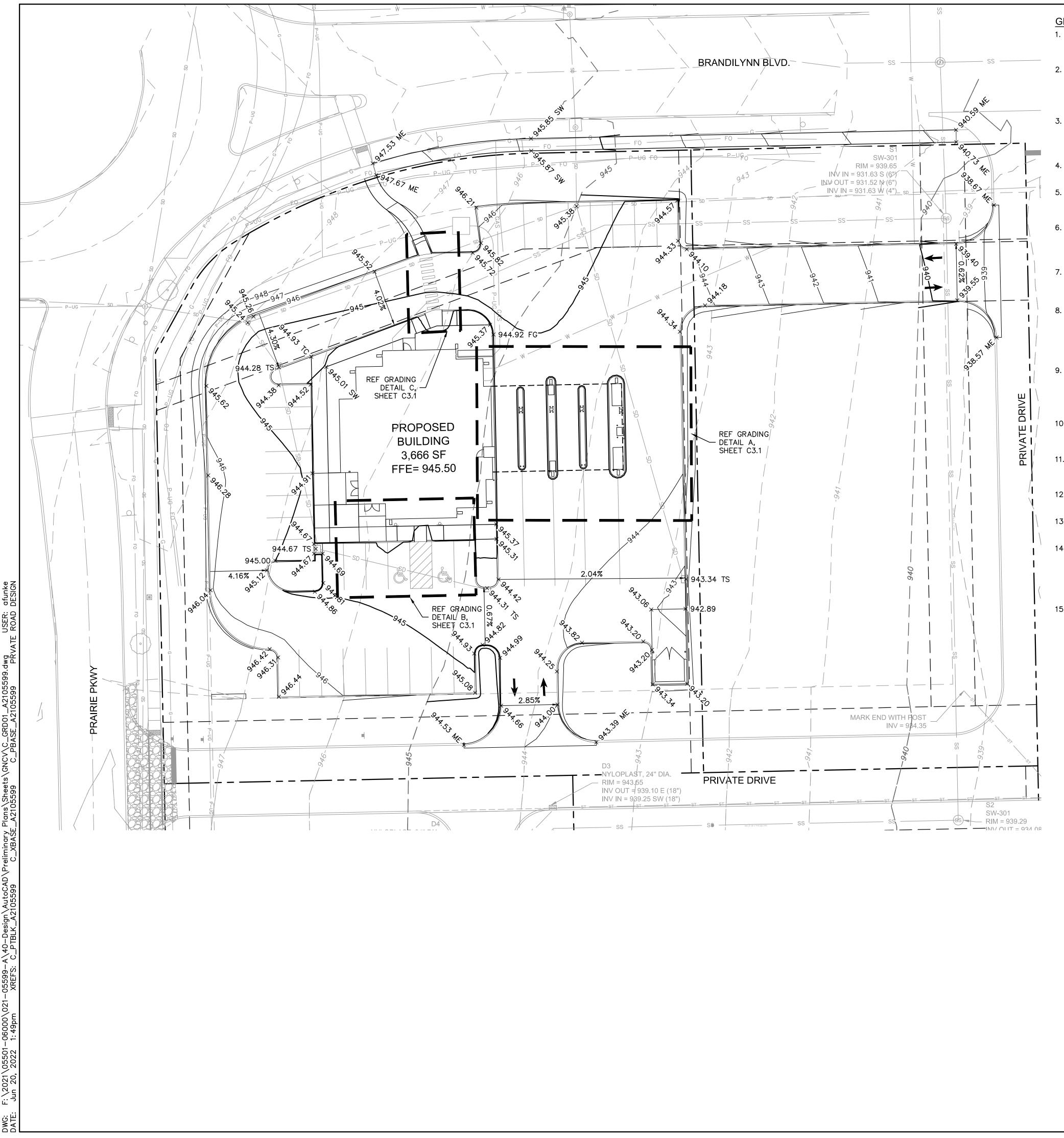
- SITE PLAN NOTES:
- ALL WORK AND MATERIALS SHALL COMPLY WITH ALL CITY/COUNTY REGULATIONS AND CODES AND O.S.H.A. STANDARDS.
- ALL WORK AND CONSTRUCTION SPECIFICATIONS FOR THIS PROJECT SHALL BE IN ACCORDANCE WITH THE PROJECT SPECIFICATIONS, CITY OF CEDAR FALLS STANDARDS AND SPECIFICATIONS AND THE 2020 IOWA STATEWIDE URBAN DESIGN AND SPECIFICATION (SUDAS). IN CASE OF A CONFLICT BETWEEN VARYING SPECIFICATIONS, THE MOST
- STRINGENT SHALL APPLY. ALL DIMENSIONS AND RADII ARE TO THE BACK OF CURB UNLESS OTHERWISE NOTED.
- PAVEMENT CONSTRUCTION SHALL BE IN COMPLIANCE WITH THE 2020 IOWA STATEWIDE URBAN DESIGN AND SPECIFICATION MANUAL (SUDAS) AND ALL CITY CODES,
- SPECIFICATIONS, AND REGULATIONS. ALL PAVEMENT MARKINGS FOR PARKING STALLS SHALL BE 4" WIDE WHITE MARKING, CONFORMING TO THE LATEST EDITION OF THE MANUAL ON UNIFORM TRAFFIC CONTROL DEVICES FOR STREETS AND HIGHWAYS (MUTCD, FEDERAL HIGHWAY ADMINISTRATION) AND ALL REVISIONS THERE TO INCLUDING LOCAL AND STATE SUPPLEMENTS.
- ALL SIGNING, PAVEMENT MARKINGS, AND OTHER TRAFFIC CONTROL DEVICES ON THE DRIVEWAY APPROACHES TO THE PUBLIC STREETS NEED TO BE IN CONFORMANCE WITH THE LATEST EDITION OF THE MUTCD AND ALL REVISIONS THERETO INCLUDING LOCAL AND STATE SUPPLEMENTS.
- CONTRACTOR SHALL REFERENCE ARCHITECTURAL PLANS FOR PRECISE BUILDING DIMENSIONS AND EXACT UTILITY ENTRANCES.
- 8. MONUMENT SIGN SHALL REQUIRE A SIGN PERMIT AND BE APPROVED UNDER SEPARATE REVIEW.

10' 20'

SCALE IN FEET



Item 2.



**GRADING NOTES** 

- SEDIMENT CONTROL DEVICES SHALL BE ADEQUATELY IN PLACE. REFER TO THE EROSION AND SEDIMENT CONTROL PLAN FOR REQUIREMENTS. THE CONTOUR LINES, SPOT ELEVATIONS AND BUILDING FLOOR ELEVATIONS SHOWN ARE TO FINISH GRADE FOR SURFACE OF PAVEMENT, TOP OF SIDEWALKS, TOP OF FLOOR SLABS, ETC. REFER TO TYPICAL SECTIONS FOR MULCH, SOD, PAVING, SLAB AND AGGREGATE BASE THICKNESS TO DEDUCT FOR SUBGRADE ELEVATIONS. ALL TOP OF CURB AND SIDEWALK ELEVATIONS SHALL BE 6" ABOVE GUTTER ELEVATIONS UNLESS OTHERWISE NOTED. IN AREAS WITH SIDEWALK ABUTTING BACK OF CURB, TOP OF CURB ELEVATIONS SHALL BE EQUAL TO SIDEWALK ELEVATIONS.
- THE CONTRACTOR SHALL FINISH GRADE SLOPES AS SHOWN NO STEEPER THAN ONE FOOT VERTICAL IN THREE FEET HORIZONTAL. CONTRACTOR SHALL GRADE LANDSCAPED AREAS TO PROVIDE POSITIVE DRAINAGE AWAY FROM BUILDINGS AND
- SIDEWALKS WHEN FINISH LANDSCAPE MATERIALS ARE IN PLACE. SLOPE SHALL BE A 2% MINIMUM. UNLESS OTHERWISE IDENTIFIED IN THE CONTRACT DOCUMENTS, SITE AND BUILDING PAD PREPARATION, GRADING AND EXCAVATION PROCEDURES SHALL CONFORM TO THE RECOMMENDATIONS OUTLINED IN THE GEOTECHNICAL REPORT (PROVIDED BY OWNER)
- 7. IN CASE OF ANY DISCREPANCIES REGARDING EARTHWORK BETWEEN THE GEOTECHNICAL REPORT (PROVIDED BY OWNER) AND THE SPECIFICATIONS SHOWN IN THESE PLANS, NOTIFY THE ENGINEER IMMEDIATELY.
- A MINIMUM OF 8" OF TOPSOIL IS TO BE PLACED ON ALL NON-PAVED SURFACES WITHIN THE LIMITS OF CONSTRUCTION EXISTING TOPSOIL MAY BE STOCKPILED FOR REUSE. CONTRACTOR SHALL BE RESPONSIBLE TO IMPORT ADDITIONAL SUITABLE TOPSOIL AS REQUIRED. REFER TO SPECIFICATIONS, 2020 SUDAS SPECIFICATION 2010 AND THE IOWA DNR GENERAL PERMIT #2
- ALL EXISTING PAVEMENT, UTILITIES, BURIED DEBRIS, RUBBLE, AND/OR STRUCTURES/FOUNDATIONS ENCOUNTERED WITHIN AREAS OF DISTURBANCE SHALL BE COMPLETELY REMOVED PRIOR TO OR DURING EARTHWORK OPERATIONS. WASTED MATERIAL SHALL NOT BE BURIED ONSITE WITHOUT THE PRIOR APPROVAL OF THE OWNER.
- 10. THE UPPER 24" OF ALL UTILITY TRENCHES IN UNPAVED AREAS SHALL BE BACKFILLED WITH COMPACTED COHESIVE SOILS. SEE GEOTECHNICAL REPORT FOR COMPACTION AND MOISTURE RECOMMENDATIONS. FINAL PAVEMENT SUBGRADES SHALL BE PROOFROLLED IMMEDIATELY PRIOR TO THE PLACEMENT OF THE PAVEMENT TO DETECT LOCALIZED AREAS OF INSTABILITY WHICH WILL BE REMOVED AND REPLACE. 12. SUITABLE FILL MATERIALS SHALL BE PLACED IN THIN LIFTS OF 4 TO 8 INCHES LOOSE MEASUREMENT, UNLESS
- OTHERWISE ALLOWED IN THE GEOTECHNICAL REPORT. 13. IF REQUIRED. THE CONTRACTOR SHALL OBTAIN ALL LOCAL AND STATE PERMITS AND AUTHORIZATION TO DISCHARGE FROM DEWATERING ACTIVITIES. 14. THE CONTRACTOR SHALL DEWATER ALL EXCAVATIONS AND TRENCHES NEEDED FOR THE CONSTRUCTION OF THE PROJECT USING MEANS/METHODS OF HIS CHOICE. ALL DEWATERING ACTIVITIES SHALL MEET THE GENERAL PERMIT #2 REQUIREMENTS. REFER TO THE GEOTECHNICAL
- DEWATERING.
- 15. ALL EXCAVATIONS AND TRENCHES SHALL BE SLOPED/SHORED/BRACED FOR PROTECTION OF PERSONNEL IN ACCORDANCE WITH OSHA REGULATIONS AND AT THE CONTRACTORS FULL DISCRETION BASED ON THE SITE CONDITIONS. OPEN EXCAVATIONS SHALL BE ADEQUATELY PROTECTED AND/OR FENCED AS NECESSARY AND FOR THE SAFETY OF THE PUBLIC.

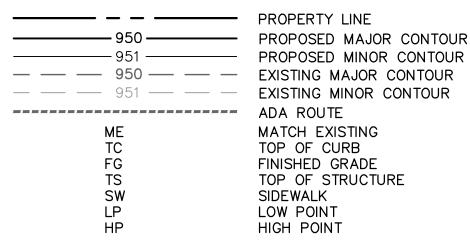
- PRIOR TO ANY GRADING OPERATIONS, ALL EROSION AND

REPORT FOR ANTICIPATED LEVELS OF GROUNDWATER AND

- 16. ALL FLOOR SLABS SHALL BEAR ON CONTROLLED FILL. 17. CONTRACTOR WILL BE HELD RESPONSIBLE FOR
- SETTLEMENT DUE TO IMPROPER COMPACTION. 18. THE CONTRACTOR SHALL NOTIFY THE OWNER/ENGINEER IMMEDIATELY IF ANY GRADING WILL TAKE PLACE BEYONI THE LIMITS OF DISTURBANCE.
- 19. IF THERE ARE TREES ON SITE THAT DO NOT SHOW UP ON THE PLANS, THE CONTRACTOR SHALL COORDINATE WITH OWNER'S REPRESENTATIVE OR ENGINEER FOR REMOVAL OR RELOCATION, IF REQUIRED.
- 20. CONTRACTOR SHALL GRADE ALL LOW SPOTS TO DRAIN. THE CONTRACTOR SHALL INFORM THE APPROPRIATE GOVERNING AGENCY, OWNER AND/OR OWNING REPRESENTATIVE PRIOR TO BEGINNING OF PROOFROLLING
- 21. ANY GEOTECHNICAL/TESTING REPORTS SOLICITED BY THE CONTRACTOR SHALL BE SUBMITTED TO THE OWNER AND THE ENGINEER.
- 22. GRADING TOLERANCES: BUILDING PAD: -0.0' TO +0.1'; PAVED AREAS -0.0' TO +0.2'; ALL OTHER AREAS: -0. TO +0.1'.
- 23. SEE SITE LAYOUT PLAN FOR ADA ACCESSIBLE ROUTES AND PAVING REQUIREMENTS. ALL ADA ACCESSIBLE STALLS/ROUTES SHALL BE CONSTRUCTED PER ADA STANDARDS.
- 24. ALL ELEVATIONS ARE TOP OF PAVEMENT UNLESS OTHERWISE NOTED. TO GET TOP OF CURB ELEVATIONS ADD 6" TO THE ELEVATION SHOWN.
- 25. THE OWNER SHALL MAINTAIN DETENTION FACILITIES UPOI COMPLETION OF THE PROJECT. 26. BACKFILL TO TOP OF CURB AND BACK OF WALK.
- 27. CONTRACTOR SHALL READ AND FOLLOW THE GEOTECHNICAL SOILS REPORT PROVIDED BY OWNE
- 28. PROOF ROLL THE EXPOSED SUBGRADE AND REPLACE WITH COMPACTED FILL TO BOTTOM OF CONCRETE DRIVES, CURBS, WALKS AND BUILDING FLOOR ELEVATION.
- 29. NATIVE SOILS, AS APPROVED BY GEOTECHNICAL ENGINEER, MAY BE REUSED FOR COMMON FILL AFTER THEY ARE SORTED TO REMOVE ALL DELETERIOUS MATERIALS SUCH AS CONCRETE, BRICKS AND OTHER RUBLE. DELETERIOUS MATERIALS SHALL BE REMOVED FROM PROJECT SITE. ALL EXCESS MATERIAL SHALL BE REMOVED FROM THE SITE BY THE CONTRACTOR.
- 30. THE UPPER 9-INCHES OF PAVEMENT SUBGRADE FILL SHOULD BE COMPACTED TO A MINIMUM OF 98% OF THE MATERIAL'S STANDARD PROCTOR MAXIMUM DRY DENSITY. FILL PLACED BELOW THIS LEVEL SHOULD BE COMPACTED TO A MINIMUM OF 95%. LOW-PLASTICITY, COHESIVE FILL SHALL BE COMPACTED AND MAINTAINED AT A WATER CONTENT BETWEEN OPTIMUM AND +4% OF OPTIMUM.
- POST-CONSTRUCTION VOLUME OF THE DETENTION BASIN WILL NEED TO BE VERIFIED AND PROVIDED TO THE CITY OF WATERLOO BEFORE A FINAL CERTIFICATE OF OCCUPANCY (CO) CA BE ISSUED.

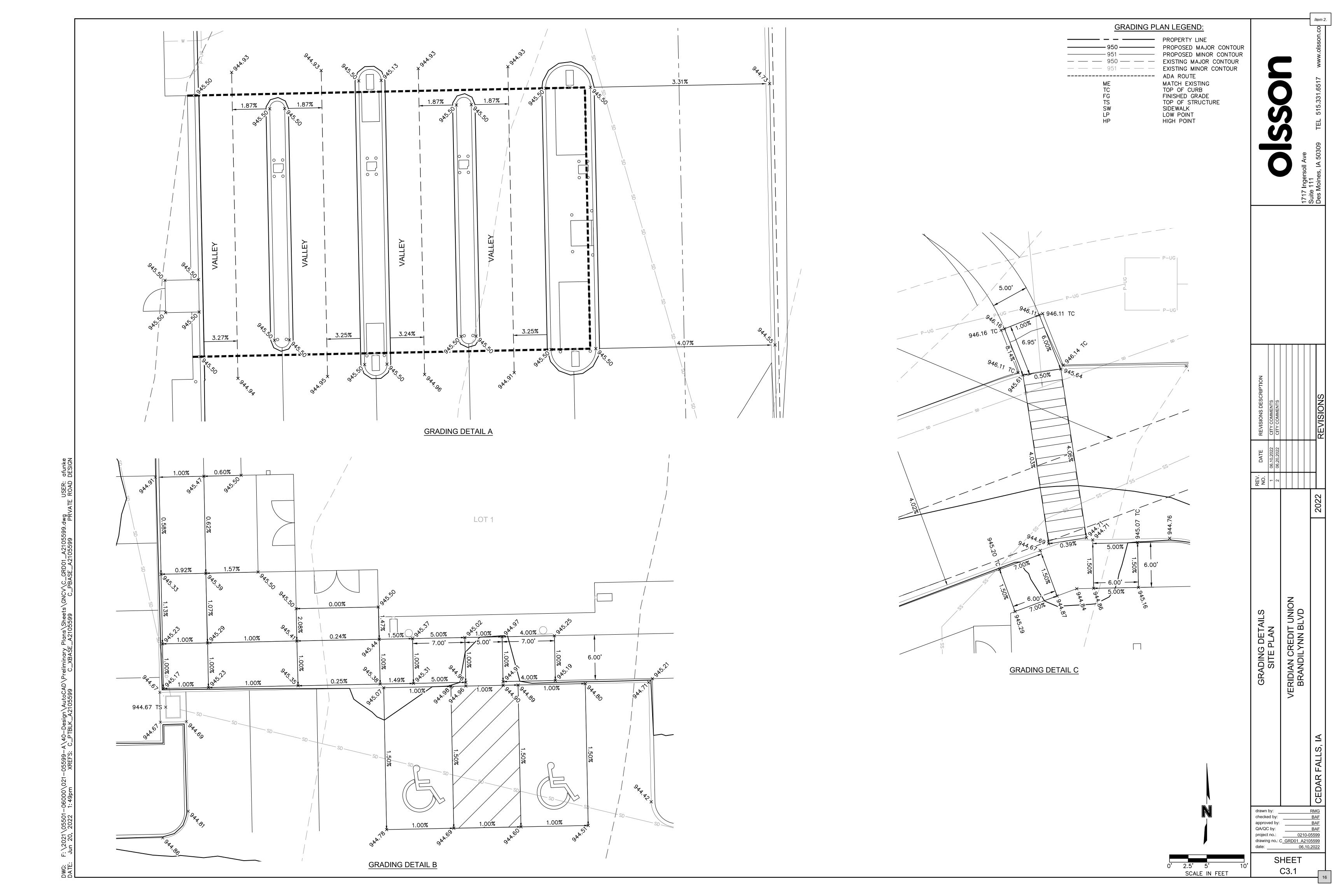
									Des Moines, IA 50309 TEL 515.331.6517 www.olsson.co
2.									
	REVISIONS DESCRIPTION	CITY COMMENTS	CITY COMMENTS						REVISIONS
	DATE	06.10.2022	06.20.2022						
	REV. NO.	-	2						2022
	GRADING PLAN	SITE PLAN				BRANDILYNN BLVD			CEDAR FALLS, IA
	drawn checke approv QA/QC project drawin date:	ed b ed by no g n	by: /: .: o.: (		201	06	0-0	RN B/ B/ 0559	IG NF NF 99 99

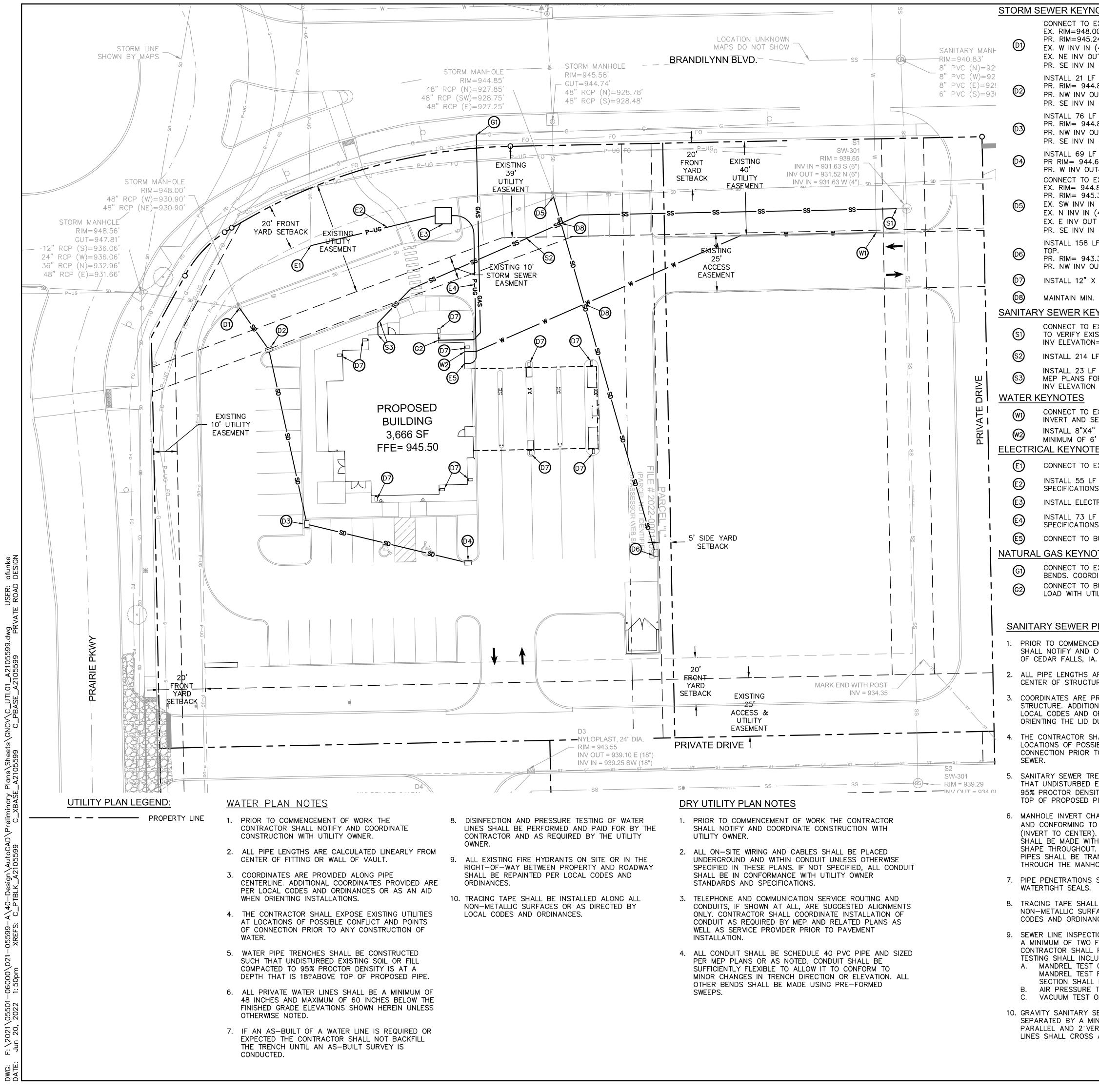
## **GRADING PLAN LEGEND:**



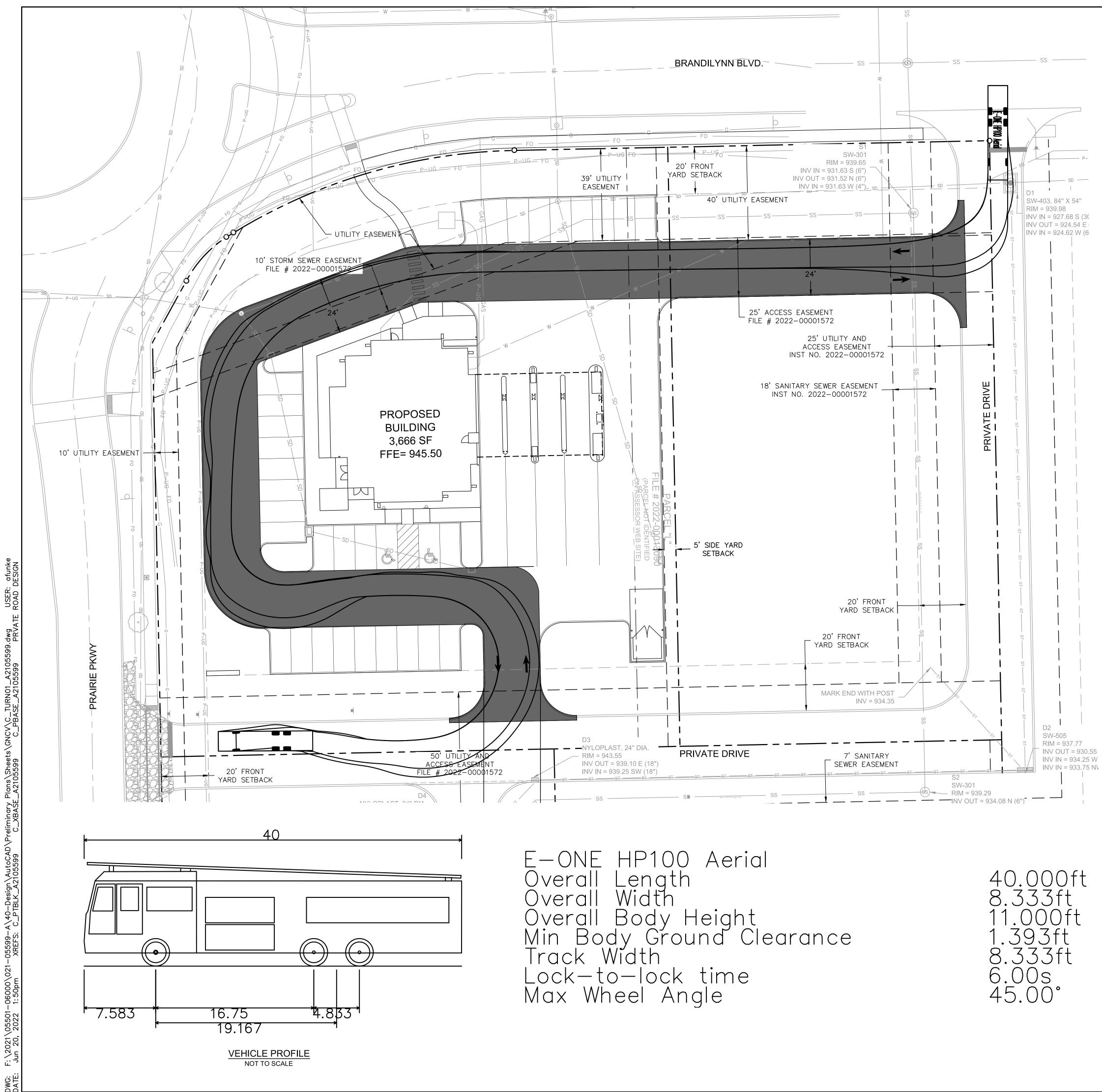
950 PROPOSED MAJOR CONTOUR MATCH EXISTING TOP OF CURB FINISHED GRADE TOP OF STRUCTURE SIDEWALK LOW POINT HIGH POINT

SCALE IN FEET





OTES	<b></b>		ltem 2.
 XISTING STORM STRUCTURE AND MODIFY RIM PER CITY OF CEDAR FALLS STANDARDS AND SPECIFICATIONS 0 4			www.olsson.co
48" RCP)= 930.90 T (48" RCP)= 930.90 (12" HDPE)= 936.00	C		0 <sup>-</sup> MMM
OF 12" HDPE @ 2.00% AND INSTALL 24" NYLOPLAST DRAIN BASIN WITH 2'X3' HIGH FLOW CURB INLET TOP. 80 JT (12" HDPE)= 936.42 (12" HDPE)= 936.52		5	515.331.6517
OF 12" HDPE @ 2.00% AND INSTALL 24" NYLOPLAST DRAIN BASIN WITH 2'X3' HIGH FLOW CURB INLET TOP. 80 JT (12" HDPE)= 938.04 (8" HDPE)= 938.14	Ŭ	Ż	TEL 515.3
OF 8" HDPE @ 2.00% AND INSTALL 24" NYLOPLAST DRAIN BASIN WITH 2'X3' HIGH FLOW CURB INLET TOP.		2	L 6(
T 939.52 XISTING STORM STRUCTURE AND MODIFY RIM PER CITY OF CEDAR FALLS STANDARDS AND SPECIFICATIONS. 85 38		Ingersoll Ave	es, IA 50309
(48" RCP)= 928.75 48" RCP)= 927.85 (48" RCP)= 927.25 (12" HDPE)= 935.38		N	Des Moine
F OF 12" HDPE @ 2.00% AND INSTALL 24" NYLOPLAST DRAIN BASIN WITH 2'X3' HIGH FLOW CURB INLET 32 JT= 938.54		(	
24" SPLASH BLOCK AND ROUTE ROOF DRAIN SO DRAINAGE DISCHARGES AWAY FROM BUILDNG.			
1.5' VERTICAL SEPARATION BETWEEN INTERSECTING UTILITIES			
XISTING SANITARY SEWER STUB PER CITY OF CEDAR FALLS STANDARDS AND SPECIFICATIONS. CONTRACTOR STING SANITARY STUB INVERT AND NOTIFY ENGINEER OF ANY DISCREPANCIES. = 931.63			
F OF 4" SCHEDULE 40 PVC PRIVATE SANITARY SEWER LINE @ 1.00% OF 4" SCHEDULE 40 PVC PRIVATE SANITARY SEWER LINE @ 5.00% & CONNECT TO BUILDING. REFERENCE R CONTINUATION = 939.50			
XISTING 8" WATER SERVICE STUB. CONTRACTOR TO FIELD VERIFY AND NOTIFY ENGINEER OF EXISTING VALVE			
& 4"X2" REDUCERS AND INSTALL 186 LF OF 2" PRIVATE WATER LINE & ASSOCIATED BENDS. MAINTAIN COVER. CONNECT TO BUILDING AND REFERENCE MEP PLANS FOR CONTINUATION $\Xi S$	Z		
XISTING POWER SOURCE, COORDINATE WITH UTILITY PROVIDER	DESCRIPTION NTS NTS		S
OF 4" PVC CONDUIT FOR PRIMARY ELECTRICAL SERVICE PER UTILITY COMPANY STANDARDS & 5. COORDINATE WITH UTILITY COMPANY BEFORE INSTALLING. RICAL TRANSFORMER. REFERENCE ELECTRICAL PLANS.			SION
OF 4" PVC CONDUIT FOR PRIMARY ELECTRICAL SERVICE PER UTILITY COMPANY STANDARDS & 5. REFERENCE ELECTRICAL PLANS.	REVISIONS CITY COMME		REVI
UILDING AND REFERENCE ELECTRICAL PLANS FOR CONTINUATION	DATE 10.2022 20.2022		
XISTING NATURAL GAS SOURCE AND INSTALL 104 LF OF 1-1/4" PRIVATE GAS LINE AND ASSOCIATED INATE WITH UTILITY PROVIDER FOR TIE-IN LOCATION. BUILDING. REFERENCE MEP PLANS FOR CONTINUATION. COORDINATE GAS METER LOCATION AND BUILDING LITY PROVIDER.	REV. DATE NO. 06.10.2022 2 06.2022		
LAN NOTES			2022
MENT OF WORK THE CONTRACTOR COORDINATE CONSTRUCTION WITH CITY			
RE CALCULATED LINEARLY FROM RE TO CENTER OF STRUCTURE.			
ROVIDED AT THE CENTER OF IAL COORDINATES PROVIDED ARE PER IRDINANCES OR AS AN AID WHEN URING INSTALLATION.			
IALL EXPOSE EXISTING UTILITIES AT BLE CONFLICT AND POINTS OF TO ANY CONSTRUCTION OF SANITARY	z		
ENCHES SHALL BE CONSTRUCTED SUCH EXISTING SOIL OR FILL COMPACTED TO TY IS AT A DEPTH THAT IS 18" ABOVE IPE.	ILITY PLAN ITE PLAN	CREDIT ILYNN B	
ANNELS SHALL BE SMOOTH, CIRCULAR, ½ THE ADJACENT PIPE SECTION CHANGES IN DIRECTION OF FLOW 1 A SMOOTH CURVE AND MAINTAIN CHANGES IN GRADE OF ADJACENT NSITIONED SMOOTHLY AND EVENLY	UTILITY SITE P	VERIDIAN ( BRANDI	
DLE. SHALL BE USE GASKETS TO ENSURE			
E BE INSTALLED ALONG ALL ACES OR AS DIRECTED BY LOCAL CES.			S, IA
ONS AND TESTING MUST BE SCHEDULED FULL BUSINESS DAYS IN ADVANCE. FURNISH ALL TESTING EQUIPMENT. JDE			R FALLS,
OF ALL GRAVITY SEWERS. IF THE FAILS ON ANY SECTION OF PIPE, THAT BE UNCOVERED AND REPLACED. TEST OF ALL GRAVITY SEWERS. OF ALL MANHOLES.	drawn by:		CEDAR
EWER AND WATER LINES SHALL BE NIMUM OF 10'HORIZONTALLY WHEN RTICALLY WHEN CROSSING. WATER ABOVE SANITARY SEWERS.	checked by: approved by: QA/QC by: project no.:	0210-0 C_UTL01_A210 06.10.	BAF BAF BAF 15599
0' 10' 20' 40' SCALE IN FEET	SI	HEET C4.0	
			17



VEHICLE ACCESS PLAN     Rev.     Date     Revisions Description       No.     0.0.0022     CITY COMMENTS     0.0.0022     CITY COMMENTS       VERIDIAN CREDIT UNION BRANDILYNN BLVD     2022     CITY COMMENTS     CITY COMMENTS       CEDAR FALLS, IA     2022     A     A     A			うつうう			Des Moines, IA 50309 TEL 515.331.6517 www.olsson.co
VEHICLE ACCESS PLAN     REV.     DATE       VEHICLE ACCESS PLAN     00.     DATE       SITE PLAN     2     06.10.2022       VERIDIAN CREDIT UNION     2     06.20.2022       BRANDILYNN BLVD     2022     1	NO					
VEHICLE ACCESS PLAN     REV.       VEHICLE ACCESS PLAN     No.       SITE PLAN     2       VERIDIAN CREDIT UNION     2       DRANDILYNN BLVD     2022						REVISIONS
VEHICLE ACCESS PLAN SITE PLAN VERIDIAN CREDIT UNION BRANDILYNN BLVD 2022						
	VEHICLE ACCESS PLAN	SITE PLAN	VERIDIAN CREDIT LINION	BRANDILYNN BLVD		

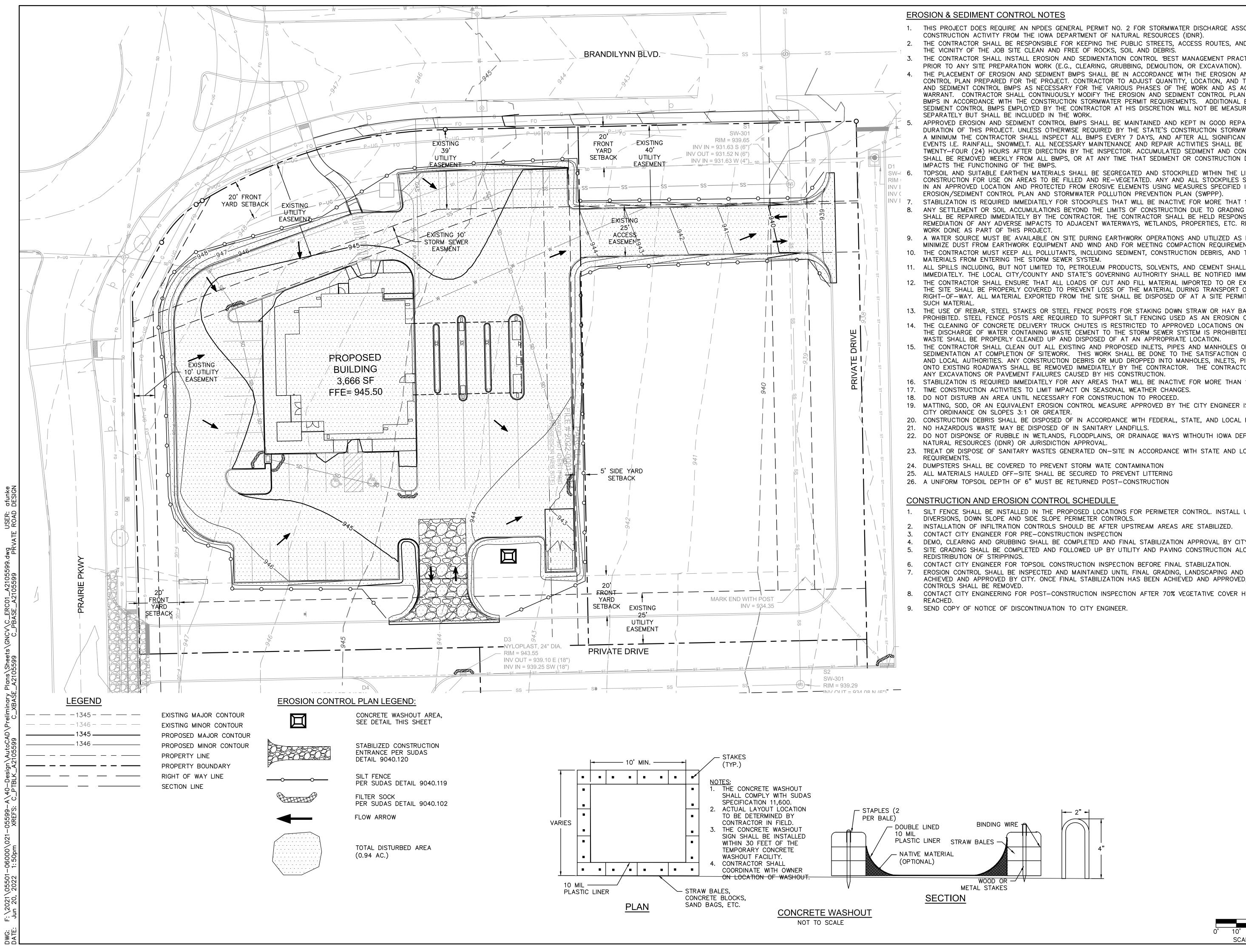
10' 20'

SCALE IN FEET

Item 2.

## PAVING LEGEND

PROPOSED FIRE LANE



1. THIS PROJECT DOES REQUIRE AN NPDES GENERAL PERMIT NO. 2 FOR STORMWATER DISCHARGE ASSO CONSTRUCTION ACTIVITY FROM THE IOWA DEPARTMENT OF NATURAL RESOURCES (IDNR).

THE VICINITY OF THE JOB SITE CLEAN AND FREE OF ROCKS, SOIL AND DEBRIS. THE CONTRACTOR SHALL INSTALL EROSION AND SEDIMENTATION CONTROL "BEST MANAGEMENT PRAC"

THE PLACEMENT OF EROSION AND SEDIMENT BMPS SHALL BE IN ACCORDANCE WITH THE EROSION A CONTROL PLAN PREPARED FOR THE PROJECT. CONTRACTOR TO ADJUST QUANTITY, LOCATION, AND AND SEDIMENT CONTROL BMPS AS NECESSARY FOR THE VARIOUS PHASES OF THE WORK AND AS AC WARRANT. CONTRACTOR SHALL CONTINUOUSLY MODIFY THE EROSION AND SEDIMENT CONTROL PLAN BMPS IN ACCORDANCE WITH THE CONSTRUCTION STORMWATER PERMIT REQUIREMENTS. ADDITIONAL SEDIMENT CONTROL BMPS EMPLOYED BY THE CONTRACTOR AT HIS DISCRETION WILL NOT BE MEASUF

APPROVED EROSION AND SEDIMENT CONTROL BMPS SHALL BE MAINTAINED AND KEPT IN GOOD REPA DURATION OF THIS PROJECT. UNLESS OTHERWISE REQUIRED BY THE STATE'S CONSTRUCTION STORMW A MINIMUM THE CONTRACTOR SHALL INSPECT ALL BMPS EVERY 7 DAYS, AND AFTER ALL SIGNIFICAN EVENTS I.E. RAINFALL, SNOWMELT. ALL NECESSARY MAINTENANCE AND REPAIR ACTIVITIES SHALL BE TWENTY-FOUR (24) HOURS AFTER DIRECTION BY THE INSPECTOR. ACCUMULATED SEDIMENT AND CON SHALL BE REMOVED WEEKLY FROM ALL BMPS, OR AT ANY TIME THAT SEDIMENT OR CONSTRUCTION

TOPSOIL AND SUITABLE EARTHEN MATERIALS SHALL BE SEGREGATED AND STOCKPILED WITHIN THE L CONSTRUCTION FOR USE ON AREAS TO BE FILLED AND RE-VEGETATED. ANY AND ALL STOCKPILES IN AN APPROVED LOCATION AND PROTECTED FROM EROSIVE ELEMENTS USING MEASURES SPECIFIED EROSION/SEDIMENT CONTROL PLAN AND STORMWATER POLLUTION PREVENTION PLAN (SWPPP).

STABILIZATION IS REQUIRED IMMEDIATELY FOR STOCKPILES THAT WILL BE INACTIVE FOR MORE THAT ANY SETTLEMENT OR SOIL ACCUMULATIONS BEYOND THE LIMITS OF CONSTRUCTION DUE TO GRADING SHALL BE REPAIRED IMMEDIATELY BY THE CONTRACTOR. THE CONTRACTOR SHALL BE HELD RESPONS REMEDIATION OF ANY ADVERSE IMPACTS TO ADJACENT WATERWAYS, WETLANDS, PROPERTIES, ETC. F

A WATER SOURCE MUST BE AVAILABLE ON SITE DURING EARTHWORK OPERATIONS AND UTILIZED AS MINIMIZE DUST FROM EARTHWORK EQUIPMENT AND WIND AND FOR MEETING COMPACTION REQUIREME 10. THE CONTRACTOR MUST KEEP ALL POLLUTANTS, INCLUDING SEDIMENT, CONSTRUCTION DEBRIS, AND

ALL SPILLS INCLUDING, BUT NOT LIMITED TO, PETROLEUM PRODUCTS, SOLVENTS, AND CEMENT SHALL IMMEDIATELY. THE LOCAL CITY/COUNTY AND STATE'S GOVERNING AUTHORITY SHALL BE NOTIFIED IMM 12. THE CONTRACTOR SHALL ENSURE THAT ALL LOADS OF CUT AND FILL MATERIAL IMPORTED TO OR E THE SITE SHALL BE PROPERLY COVERED TO PREVENT LOSS OF THE MATERIAL DURING TRANSPORT ( RIGHT-OF-WAY. ALL MATERIAL EXPORTED FROM THE SITE SHALL BE DISPOSED OF AT A SITE PERMIT

13. THE USE OF REBAR, STEEL STAKES OR STEEL FENCE POSTS FOR STAKING DOWN STRAW OR HAY BA PROHIBITED. STEEL FENCE POSTS ARE REQUIRED TO SUPPORT SILT FENCING USED AS AN EROSION 14. THE CLEANING OF CONCRETE DELIVERY TRUCK CHUTES IS RESTRICTED TO APPROVED LOCATIONS ON THE DISCHARGE OF WATER CONTAINING WASTE CEMENT TO THE STORM SEWER SYSTEM IS PROHIBITE WASTE SHALL BE PROPERLY CLEANED UP AND DISPOSED OF AT AN APPROPRIATE LOCATION.

SEDIMENTATION AT COMPLETION OF SITEWORK. THIS WORK SHALL BE DONE TO THE SATISFACTION OF AND LOCAL AUTHORITIES. ANY CONSTRUCTION DEBRIS OR MUD DROPPED INTO MANHOLES, INLETS, PI ONTO EXISTING ROADWAYS SHALL BE REMOVED IMMEDIATELY BY THE CONTRACTOR. THE CONTRACTO ANY EXCAVATIONS OR PAVEMENT FAILURES CAUSED BY HIS CONSTRUCTION. 16. STABILIZATION IS REQUIRED IMMEDIATELY FOR ANY AREAS THAT WILL BE INACTIVE FOR MORE THAN

19. MATTING, SOD, OR AN EQUIVALENT EROSION CONTROL MEASURE APPROVED BY THE CITY ENGINEER

20. CONSTRUCTION DEBRIS SHALL BE DISPOSED OF IN ACCORDANCE WITH FEDERAL, STATE, AND LOCAL 22. DO NOT DISPONSE OF RUBBLE IN WETLANDS, FLOODPLAINS, OR DRAINAGE WAYS WITHOUTH IOWA DEF

23. TREAT OR DISPOSE OF SANITARY WASTES GENERATED ON-SITE IN ACCORDANCE WITH STATE AND LO

25. ALL MATERIALS HAULED OFF-SITE SHALL BE SECURED TO PREVENT LITTERING

26. A UNIFORM TOPSOIL DEPTH OF 6" MUST BE RETURNED POST-CONSTRUCTION

SILT FENCE SHALL BE INSTALLED IN THE PROPOSED LOCATIONS FOR PERIMETER CONTROL. INSTALL

INSTALLATION OF INFILTRATION CONTROLS SHOULD BE AFTER UPSTREAM AREAS ARE STABILIZED.

SITE GRADING SHALL BE COMPLETED AND FOLLOWED UP BY UTILITY AND PAVING CONSTRUCTION ALC

CONTACT CITY ENGINEER FOR TOPSOIL CONSTRUCTION INSPECTION BEFORE FINAL STABILIZATION.

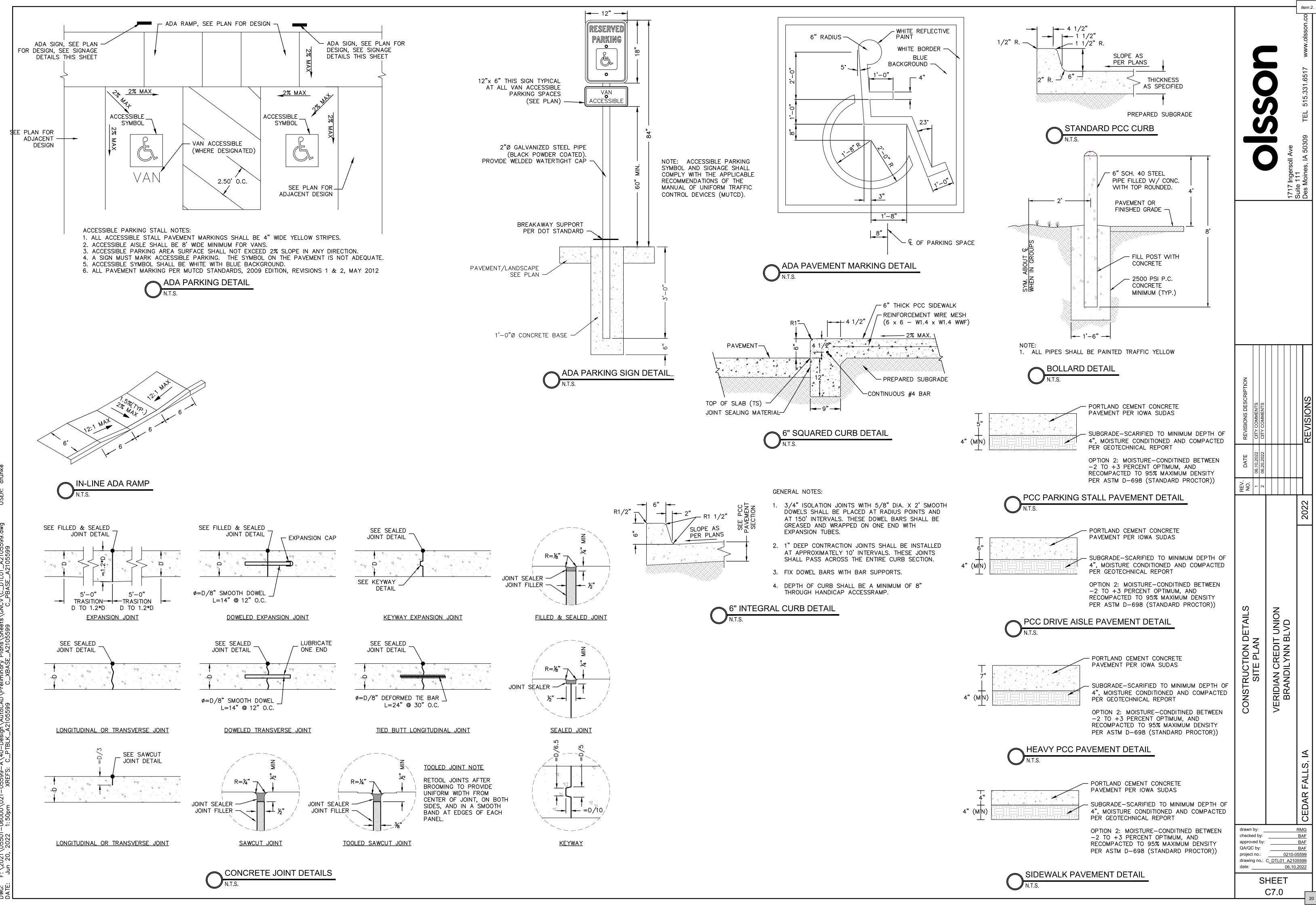
EROSION CONTROL SHALL BE INSPECTED AND MAINTAINED UNTIL FINAL GRADING, LANDSCAPING AND ACHIEVED AND APPROVED BY CITY. ONCE FINAL STABILIZATION HAS BEEN ACHIEVED AND APPROVED

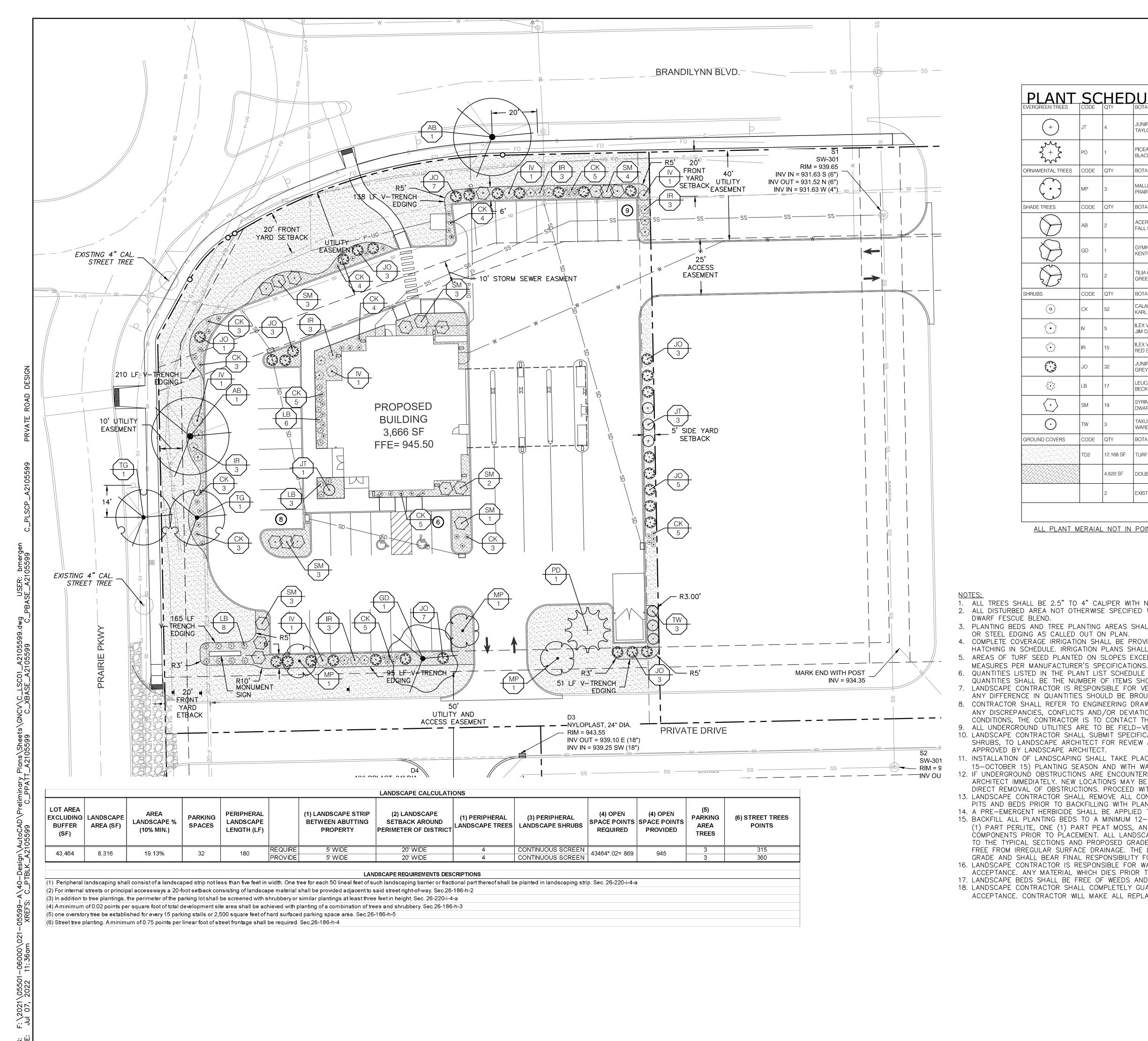
CONTACT CITY ENGINEERING FOR POST-CONSTRUCTION INSPECTION AFTER 70% VEGETATIVE COVER I

							_	lt	em 2	2.
OCIATED WITH D WATERWAYS IN TICES" (BMPS) ND SEDIMENT TYPE OF EROSION CTUAL CONDITIONS I WITH CURRENT EROSION AND RED OR PAID FOR AIR FOR THE VATER PERMIT, AT IT PRECIPITATION COMPLETED WITHIN NSTRUCTION DEBRIS DEBRIS ADVERSELY IMITS OF SHALL BE PLACED IN THE 14 DAYS.				うつつう					Des Moines, IA 50309 IEL 515.331.6517 www.olsson.co	
OR EROSION SIBLE FOR ESULTING FROM REQUIRED TO NTS. TRENCH BACKFILL BE CLEANED UP MEDIATELY. XPORTED FROM ON PUBLIC TTED TO ACCEPT ALES IS CONTROL MEASURE. THE JOB SITE. D. ALL CONCRETE OF DEBRIS AND OF THE OWNER IPES OR TRACKED OR SHALL REPAIR 14 DAYS.										
IS REQUIRED BY REGULATIONS. PARTMENT OF OCAL	E REVISIONS DESCRIPTION	022 CITY COMMENTS	022 CITY COMMENTS						REVISIONS	
UPSTREAM	REV. NO. DATE	1 06.10.2022	2 06.20.2022							
Y. ONG WITH STABILIZATION IS D, SEDIMENT HAS BEEN									2022	
	EROSION CONTROL PLAN	SITE PLAN			VERIUIAN CREDIT UNION	BRANDILYNN BLVD			LLS, IA	
20' 40'	drawn checke approv QA/QC project drawin date:	ed b ved C by t no ig ni	by: /: .: o.: (			06	0-0	RM BA BA 559 559	F F F 9 9	

C6.0

SCALE IN FEET





S	SC		DULE BOTANICAL / COMMON NAME	SIZE	OPEN SPACE POINTS	STREET TREE POINTS
	JT	4	JUNIPERUS VIRGINIANA 'TAYLOR' TAYLOR EASTERN REDCEDAR	6`-8`HT	80	
	PD	1	PICEA GLAUCA 'DENSATA' BLACK HILLS WHITE SPRUCE	6`-8` HT	80	
EES	CODE	QTY	BOTANICAL / COMMON NAME	SIZE		
	MP	3	MALUS X 'PRAIRIFIRE' PRAIRIFIRE CRABAPPLE	1.5" CAL	60	
	CODE	QTY	BOTANICAL / COMMON NAME	SIZE		
	AB	2	ACER SACCHARUM 'BAILSTA' TM FALL FIESTA SUGAR MAPLE	2.5" CAL	80	80
	GD	1	GYMNOCLADUS DIOICA 'ESPRESSO' KENTUCKY COFFEETREE	2.5" CAL	80	
	TG	2	TILIA CORDATA 'GREENSPIRE' GREENSPIRE LITTLELEAF LINDEN	2.5" CAL	80	80
	CODE	QTY	BOTANICAL / COMMON NAME	SIZE		
	СК	52	CALAMAGROSTIS X ACUTIFLORA 'KARL FOERSTER' KARL FOERSTER FEATHER REED GRASS	2 GAL	150	
	IV	5	ILEX VERTICILLATA 'JIM DANDY' JIM DANDY WINTERBERRY	5 GAL	20	
	IR	15	ILEX VERTICILLATA 'RED SPRITE' RED SPRITE WINTERBERRY	5 GAL	60	
	JO	32	JUNIPERUS VIRGINIANA 'GREY OWL' GREY OWL EASTERN REDCEDAR	5 GAL	50	
	LB	17	LEUCANTHEMUM X SUPERBUM 'BECKY' BECKY SHASTA DAISY	2 GAL	85	
	SM	19	SYRINGA MEYERI 'PALIBIN' DWARF KOREAN LILAC	5 GAL	90	
	TW	3	TAXUS X MEDIA 'WARDII' WARD ANGLO-JAPANESE YEW	5 GAL	30	
	CODE	QTY	BOTANICAL / COMMON NAME	SIZE		
	TD2	12,168 SF	TURF SEED DROUGHT TOLERANT DWARF FESCUE BLEND	SEED		
		4,620 SF	DOUBLE GROUND HARDWOOD MULCH			
		2	EXISTING STREET TREES	4" CAL		200
				TOTAL	945	360

NO. RIDIAN CREDIT UNI BRANDILYNN BLVD AN \_ANDSCAPE PL SITE PLAN Ш

С

RMG

BA

BAF

BAF

0210-05599

06.10.2022

drawing no.: C\_LSC01\_A2105599

SHEET

L1.0

drawn by:

checked by:

QA/QC by:

project no.:

date:

approved by:

Item 2.

ALL PLANT MERAIAL NOT IN POINTS CALCULATION IS USED FOR CONTINUOUS PARKING LOT SCREEN

ALL TREES SHALL BE 2.5" TO 4" CALIPER WITH NO MORE THAN 50% OF THE TREES IN ANY ONE CALIPER SIZE.
 ALL DISTURBED AREA NOT OTHERWISE SPECIFIED WITH GROUNDCOVER SHALL BE PLANTED WITH TURF SEED - DROUGHT TOLERANT DWARE FESCUE BLEND

3. PLANTING BEDS AND TREE PLANTING AREAS SHALL RECEIVE BROWN HARDWOOD MULCH AT A DEPTH OF 3" WITH SHOVEL-CUT EDGE OR STEEL EDGING AS CALLED OUT ON PLAN.

 COMPLETE COVERAGE IRRIGATION SHALL BE PROVIDED BY CONTRACTOR FOR ALL TURF AND MULCHED PLANTING AREAS, REFER TO HATCHING IN SCHEDULE. IRRIGATION PLANS SHALL BE SUBMITTED TO LANDSCAPE ARCHITECT FOR REVIEW PRIOR TO INSTALLATION.
 AREAS OF TURF SEED PLANTED ON SLOPES EXCEEDING 4:1 (SEE GRADING PLANS) SHALL BE INSTALLED WITH AN EROSION CONTROL MEASURES PER MANUFACTURER'S SPECIFICATIONS.

6. QUANTITIES LISTED IN THE PLANT LIST SCHEDULE ARE FOR ESTIMATES ONLY. TREES, SHRUBS, AND GROUND COVER OF CONTRACT QUANTITIES SHALL BE THE NUMBER OF ITEMS SHOWN ON THE DRAWINGS.

 LANDSCAPE CONTRACTOR IS RESPONSIBLE FOR VERIFYING ALL QUANTITIES SHOWN ON THESE PLANS BEFORE PRICING THE WORK. ANY DIFFERENCE IN QUANTITIES SHOULD BE BROUGHT TO THE ATTENTION OF THE LANDSCAPE ARCHITECT FOR CLARIFICATION.
 CONTRACTOR SHALL REFER TO ENGINEERING DRAWINGS FOR ANY AND ALL EXISTING AND/OR PROPOSED UTILITIES. IF THERE ARE ANY DISCREPANCIES, CONFLICTS AND/OR DEVIATIONS BETWEEN THE LANDSCAPE DRAWINGS AND THE EXISTING OR PROPOSED CONDITIONS, THE CONTRACTOR IS TO CONTACT THE LANDSCAPE ARCHITECT IMMEDIATELY.
 ALL UNDERGROUND UTILITIES ARE TO BE FIELD-VERIFIED PRIOR TO COMMENCEMENT OF WORK.

 ALL UNDERGROUND UTILITIES ARE TO BE FIELD-VERIFIED PRIOR TO COMMENCEMENT OF WORK.
 10. LANDSCAPE CONTRACTOR SHALL SUBMIT SPECIFICATIONS OF SEED, SOIL, AND MULCH, AND REPRESENTATIVE PHOTOS OF TREES AND SHRUBS, TO LANDSCAPE ARCHITECT FOR REVIEW AND ACCEPTANCE PRIOR TO COMMENCEMENT OF WORK. SUBSTITUTIONS MUST BE

11. INSTALLATION OF LANDSCAPE ARCHITECT. 11. INSTALLATION OF LANDSCAPING SHALL TAKE PLACE DURING EITHER THE SPRING (MARCH 15 – JUNE 15) OR FALL (SEPTEMBER 15-OCTOBER 15) PLANTING SEASON AND WITH WATER AVAILABLE FOR IRRIGATION PURPOSES.

 IF UNDERGROUND OBSTRUCTIONS ARE ENCOUNTERED IN EXCAVATION FOR PLANTING OF TREES OR SHRUBS, NOTIFY LANDSCAPE ARCHITECT IMMEDIATELY. NEW LOCATIONS MAY BE SELECTED BY LANDSCAPE ARCHITECT OR INSTRUCTIONS MAY BE ISSUED TO DIRECT REMOVAL OF OBSTRUCTIONS. PROCEED WITH WORK ONLY AFTER APPROVAL OF LANDSCAPE ARCHITECT.
 LANDSCAPE CONTRACTOR SHALL REMOVE ALL CONSTRUCTION DEBRIS AND MATERIALS INJURIOUS TO PLANT GROWTH FROM PLANTING

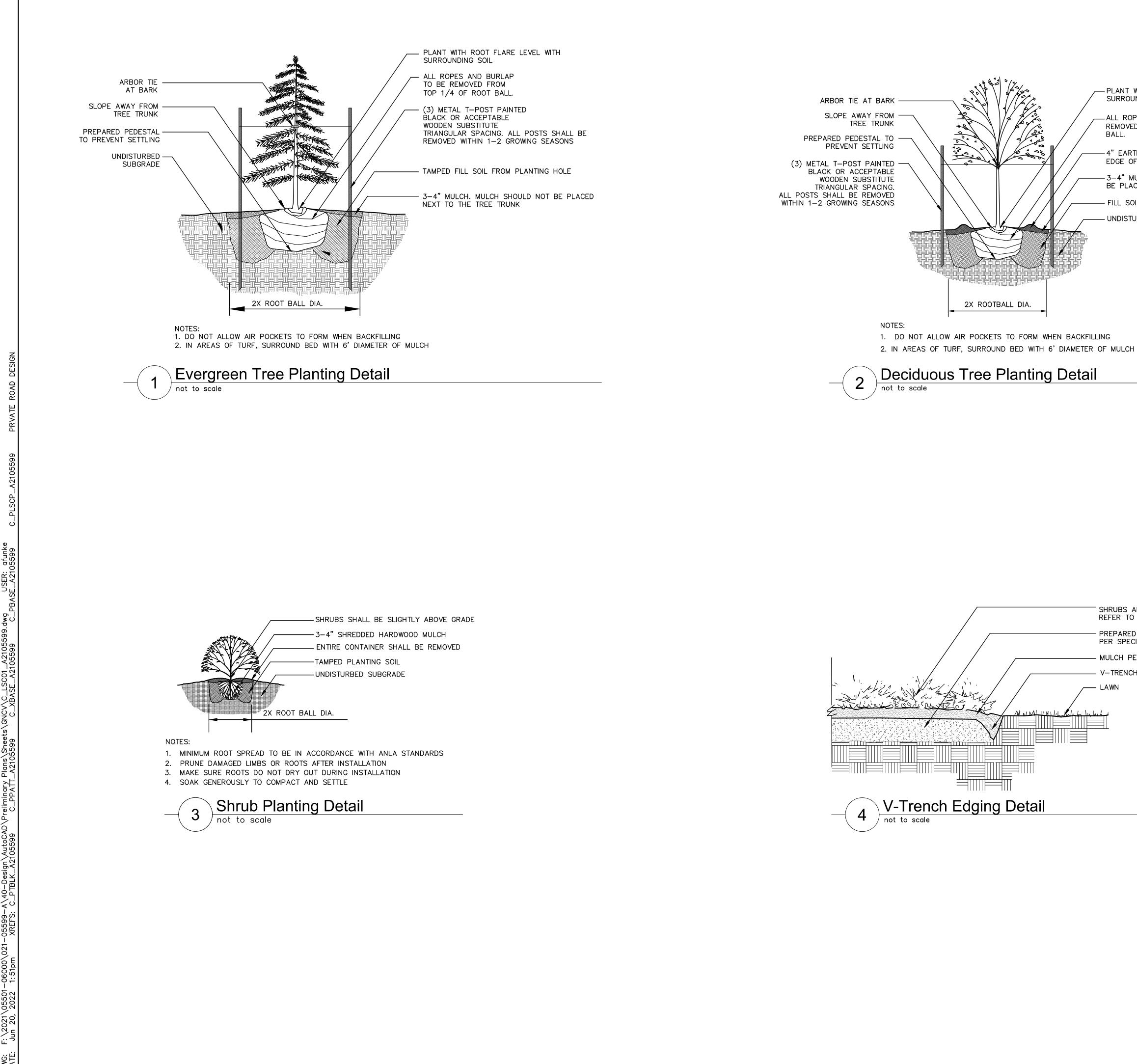
PITS AND BEDS PRIOR TO BACKFILLING WITH PLANTING MIX. 14. A PRE-EMERGENT HERBICIDE SHALL BE APPLIED TO ALL PLANTING BEDS PRIOR TO THE INSTALLATION OF ANY PLANT MATERIAL. 15. BACKFILL ALL PLANTING BEDS TO A MINIMUM 12-INCH DEPTH WITH PLANTING SOIL MIX. PLANTING SOIL MIX SHALL CONSIST OF ONE

(1) PART PERLITE, ONE (1) PART PEAT MOSS, AND TWO (2) PARTS CLEAN LOAM TOPSOIL. THOROUGHLY MIX PLANTING SOIL COMPONENTS PRIOR TO PLACEMENT. ALL LANDSCAPE AREAS SHALL BE UNIFORMLY GRADED SO THAT FINISHED SURFACES CONFORM TO THE TYPICAL SECTIONS AND PROPOSED GRADES SHOWN. FINISHED SURFACES SHALL BE REASONABLY SMOOTH, COMPACTED AND FREE FROM IRREGULAR SURFACE DRAINAGE. THE LANDSCAPE CONTRACTOR SHALL BE RESPONSIBLE FOR ESTABLISHING THE FINISH GRADE AND SHALL BEAR FINAL RESPONSIBILITY FOR PROPER SURFACE DRAINAGE OF PLANTED AREAS.

 LANDSCAPE CONTRACTOR IS RESPONSIBLE FOR WATERING AND GENERAL HEALTH OF ALL PLANT MATERIALS UNTIL FINAL ACCEPTANCE. ANY MATERIAL WHICH DIES PRIOR TO ACCEPTANCE OF WORK SHALL BE PROMPTLY REMOVED AND REPLACED.
 LANDSCAPE BEDS SHALL BE FREE OF WEEDS AND VOLUNTEER PLANT MATERIAL.

18. LANDSCAPE CONTRACTOR SHALL COMPLETELY GUARANTEE ALL WORK FOR A PERIOD OF ONE YEAR BEGINNING AT THE DATE OF ACCEPTANCE. CONTRACTOR WILL MAKE ALL REPLACEMENTS PROMPTLY UNDER THIS GUARANTEE (AS PER DIRECTION OF OWNER).

10° 20° SCALE IN FEET



SURROUNDING SOIL

\_\_\_\_ALL ROPES AND BURLAP SHALL BE REMOVED FROM TOP 1/3 OF ROOT BALL.

— 4" EARTH SAUCER BEYOND EDGE OF ROOT BALL.

BE PLACED NEXT TO TREE TRUNK

— UNDISTURBED SUBGRADE

SHRUBS AND GROUNDCOVER REFER TO PLANS FOR PLANT TYPES

PREPARED SOIL MIX PER SPECIFICATIONS - MULCH PER SPECIFICATIONS - V-TRENCH EDGE

00 0.0 0.1 0.1 0.2 0.3 0.5 0.7 1.0 1.3 1.9 2.3 2.4 2.3 2.8 3.8 3.1 2.8 3.8 3.1 2.8 3.0 3.4 3.3 3.1 3.1 3.4 3.4 2.9 2.2 1.7 1.4 1.0 0.7 0.5 0.4 0.2 0.2 0.2 0.0 0.0 0.0 0.0 0.0 0.0 0.0
0.0 $0.0$ $0.1$ $0.1$ $0.1$ $0.1$ $0.2$ $0.3$ $0.2$ $0.3$ $0.4$ $0.5$ $0.6$ $0.6$ $0.7$ $0.7$ $0.7$ $0.7$ $0.5$ $0.6$ $0.6$ $0.7$
+0.0 +0.1 +0.1 +0.1 +0.1 +0.1 +0.1 +0.1
+0.0 +0.0 +0.0 +0.0 +0.0 +0.0 +0.0 +0.0
+0. +0. +0. +0. +0. +0. +0. +0. +0. +0.
LIGHT CALCS
AVERAGE MAXIMUM MAX : MIN MAX : MIN AVERAGE : MIN
2.3 FC 5.1 FC 0.7 FC 7.3 : 1 3.3 : 1


Ø NORTH

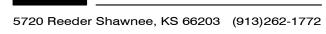
ELECTRICAL PHOTOMETRIC PLAN SCALE: 1" = 20'-0"

PHOTOME	REVIS	Veridian Credit Union	5/23/2 DARI SEIDE 2395		
TRICS	ION	Brandilynn Blvd, Cedar Falls, Iowa 5061	N ES	401 8th Ave. SE = Cedar Rapids, Iowa = 52401 Des Moines = Kansas City = Minneapolis = Nashville = Omaha www.primus-companies.com 319.393.4831	Item 2

JS/MS 20109 05.26.2022

PH1 23









Cedar Falls, Iowa Credit Union Branch eridian New 20109 06.02.2022

24



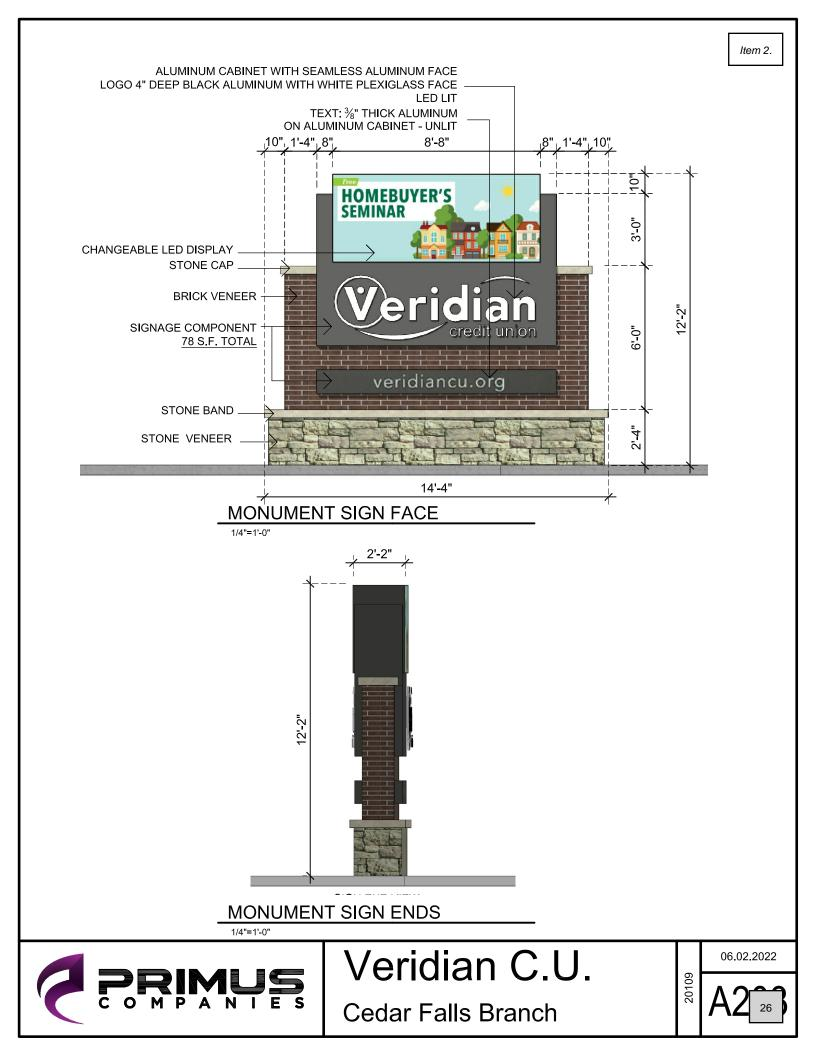
1 SOUTH ELEVATION

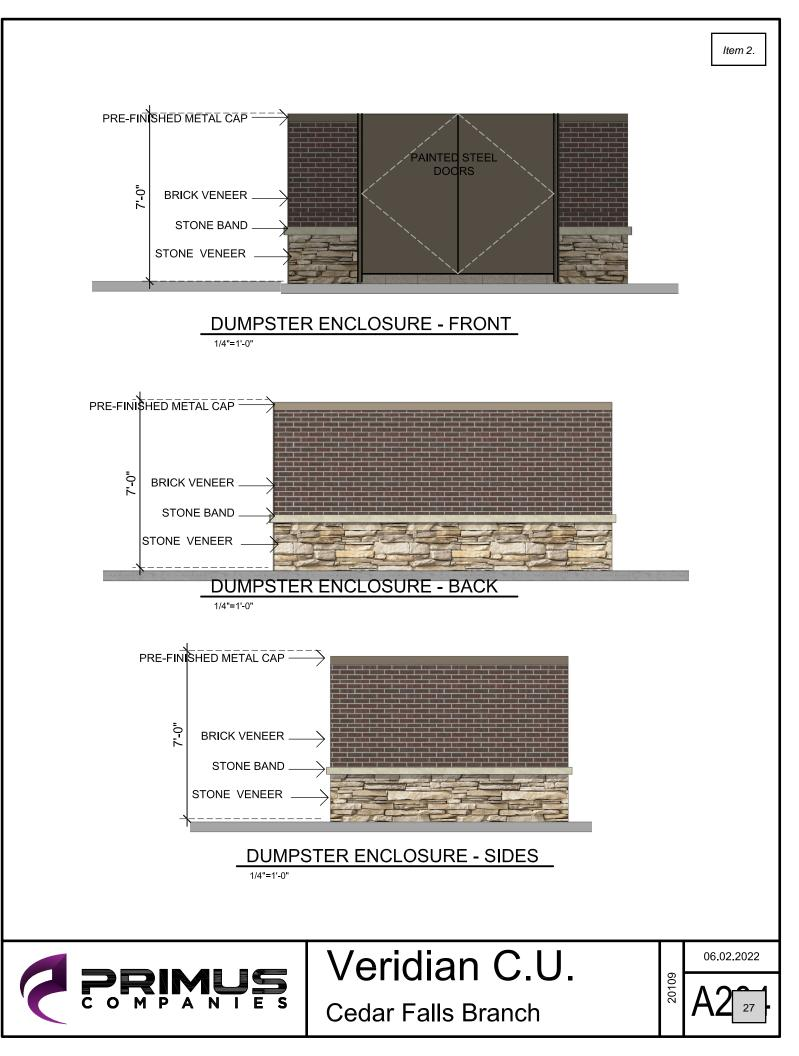
#### EXTERIOR FINISH SELECTIONS:

ANAMOSA LIMESTONE ROCKFACE - RANDOM BROKEN COURSED ASHLAR
CUT STONE TO MATCH VENEER - SMOOTH FINISH (CAST STONE TO MATCH VENEER AS ALTERNATE BID)
UNITED BRICK & TILE - SMOKED TUDOR 12" UTILITY
NICHIHA - ILLUMINATION SERIES AWP3030 MATCH SHERWIN-WILLIAMS SW7075 WEB GRAY
NICHIHA - VINTAGE WOOD SERIES AWP3030 - CEDAR
METAL DESIGN SYSTEMS - CLEAR ANODIZED ALUMINUM
KAWNEER - CLEAR ANODIZED ALUMINUM. CLEAR, LOW-E INSULATED GLAZING.
WHITE PVC OR TPO
GREEN AT ENTRANCE TOWER. COLOR TO MATCH CLEAR ANODIZED ALUMINUM ELSEWHERE.
COLOR TO MATCH CLEAR ANODIZED ALUMINUM.
COLOR TO MATCH GREEN COPING AT ENTRANCE TOWER.
COLOR TO MATCH GREEN COPING AT ENTRANCE TOWER.
SHERWIN-WILLIAMS - SW7027 WELL-BRED BROWN.













Veridian Credit Union New Branch

Item 2.





#### Item 3.



## DEPARTMENT OF COMMUNITY DEVELOPMENT

City of Cedar Falls 220 Clay Street Cedar Falls, Iowa 50613 Phone: 319-273-8606 Fax: 319-273-8610 www.cedarfalls.com

## MEMORANDUM

Planning & Community Services Division

- TO: Planning & Zoning Commission
- FROM: Thom Weintraut, AICP, Planner III Matthew Tolan, EI, Civil Engineer II
- **DATE:** July 7, 2022
- **SUBJECT:** Western Home Community Tenth Addition preliminary and final plat.
  - REQUEST: Request to approve the preliminary and final plat for Western Home Communities Tenth Addition, Cases #PP22-001 and #FP22-002
- PETITIONER: Western Home Independent Living Services, Inc., owner; Western Home Communities, developer; Wayne Claassen Engineering and Surveying, Inc., Engineer
  - LOCATION: The property is located on the north and south side of Wild Rye Way between Prairie Parkway and Bluebell Road.

## PROPOSAL

The petitioner has submitted a preliminary and final plat application concurrently to replat Lots 16 and 21 thru 31 of Pinnacle Prairie Business Center North and a remnant parcel, Parcel 'D,' into two lots for the expansion of the Western Home Communities. The property is located on the north and south side of Wild Rye Way between Prairie Parkway and Bluebell Road. Lot 1 on the south side of Wild Rye Way will contain nine (9) duplex units and Lot 2 on the north side will have ten (10) duplex units. The lots will have individual driveway access from Bluebell



Road and Wild Rye Way in addition to an access easement from Wild Rye Way serving four (4) of the duplex units at the southeast corner of Lot 1. The MercyOne Bluebell Clinic is located west of the site, Dr. Shawn Reese Periodontics to the north, Cedar Valley OrthoAgility Center and the Parkway Family Dentistry office to the east, and the Western Homes Communities to the south.

## BACKGROUND

The property is part of the Pinnacle Prairie Master Plan development which was initially approved by the City in 2004 with amendments made in 2015, 2021 and most recent amendment in June of 2022 to allow the expansion of the Western Home Communities. This area of the Master Plan was amended from Multi-Family and Mixed Use to Western Home; however, because the underlying zoning is MU: Mixed Use, no zoning changes were necessary to allow this type of development. With the most recent amendment, Western Homes submitted a concept plan with the layout of the residential buildings as



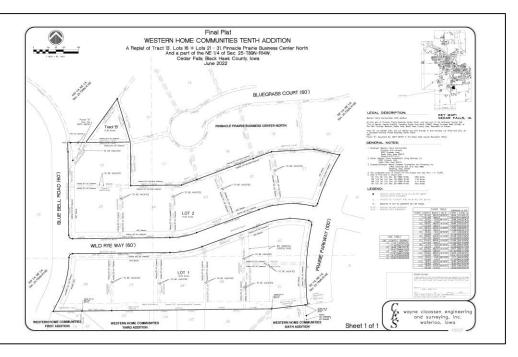
part of the review process for the Master Plan amendment and since the public infrastructure is already in place the concept plan was recommended for approval as a site plan at that time.

The preliminary and final plats are the final two steps in the process for the construction of the duplexes, which will be managed by Western Home Communities in a similar manner as their previous additions.

A storm water plan was created for the final plat of Pinnacle Prairie Business Center North and storm sewers constructed accordingly. An updated stormwater management plan has been submitted for the proposed residential development.

## **ANALYSIS**

The petitioner, Western Home Communities, proposes a preliminary and final plat for Western Home Communities Tenth Addition; a Replat of Tract "B", Lots 16, + 21 – 31 Pinnacle Prairie Business Center North. The total acreage for the two lots is 12.09 acres. Again, the site is located on the north and south side of Wild Rye Way between Bluebell Road and Prairie Parkway. The property is zoned Mixed Use (MU). The proposed plat is



consistent with the approved Pinnacle Prairie MU District Master Plan, recently amended.

The public improvements, including streets, water and sewer mains, storm sewers, and a segment of the Pinnacle Prairie Trail, were constructed with the previous subdivision, Pinnacle Prairie Business Center North, which was approved in May 2015. The only remaining public infrastructure to be installed is the public sidewalks, which will be constructed at the time the dwelling units are built. The Deed of Dedication notes that a private association will be established to maintain the private drive, stormwater detention facilities, greenspace and common shared property.

With regard to stormwater management for the new residential development, stormwater will be directed to a series of private detention basins that will drain into the existing storm sewers constructed previously. As is typical, a maintenance and repair agreement between the developer and the City will be required at the time City Council approves the final plat.

The front setbacks are provided on the plat and all structures will be 25 feet from the right-ofway. The side and rear yard setbacks will be determined by the width of the drainage and utility easements, which will need to be illustrated on the plat. Staff is currently working with the applicant to identify the proper locations for the drainage easements.

The staff is also working with the applicant to amend the Deed of Dedication to follow the final edits of the preliminary plat and final plat. The applicant has supplied the following required documents for a final plat including the Surveyor Certificate, Black Hawk County Auditor approval of the subdivision name, and the final plat. The property owner does not have a mortgage on the property; therefore a statement from a lienholder is not required. An Attorney's Title Opinion has not yet been submitted, but will be required before the plats can be approved by City Council.

The City Code states that the final plat must be in substantial conformance with the preliminary plat. The proposed final plat is conforming to the preliminary plat; however, revisions will be necessary to address outstanding comments associated with the most recent staff review on July 7, 2022.

## **TECHNICAL COMMENTS**

City technical staff, including Cedar Falls Utilities (CFU) personnel, has noted the following:

Stormwater drainage easements will be needed in the areas along the west, south and northeast portions of Lot 1 and along the north side of Lot 2 to delineate the areas on the property reserved for stormwater drainage. Staff is working with the applicant to make the necessary changes to the Deed of Dedication to reflect maintenance of all private utilities and stormwater maintenance. In addition, a number of minor corrections are needed for clarity and legibility.

CFU states that the water, gas, and communication services are available to the site. There are existing 8" water services stubbed into the existing lots, which if not reused, shall be abandoned at the water main according to the water service policy. The developer is responsible for the construction of an additional water main and fire hydrant and services for the proposed villa sites on original Lot 31 and the south half of original Lot 29. Private sanitary sewer lines will be constructed to serve each duplex and extended along the private drive that serves the duplexes in the southeast corner of the subdivision.

## STAFF RECOMMENDATION

Gather any comments from the Planning and Zoning Commission and public then continue the discussion at the next Planning and Zoning Commission meeting on July 27, 2022 with the following conditions.

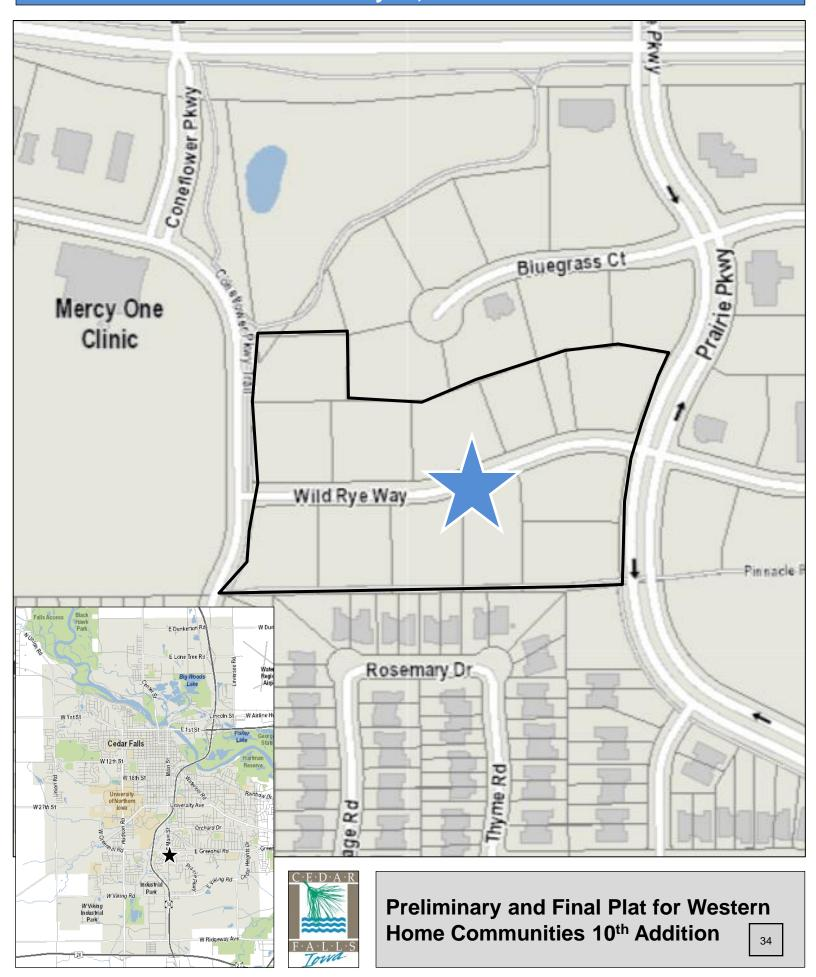
- 1) Any comments or direction specified by the Planning & Zoning Commission.
- 2) Conform to all city staff recommendations and technical requirements.

## PLANNING AND ZONING

Discussion 7/13/2022

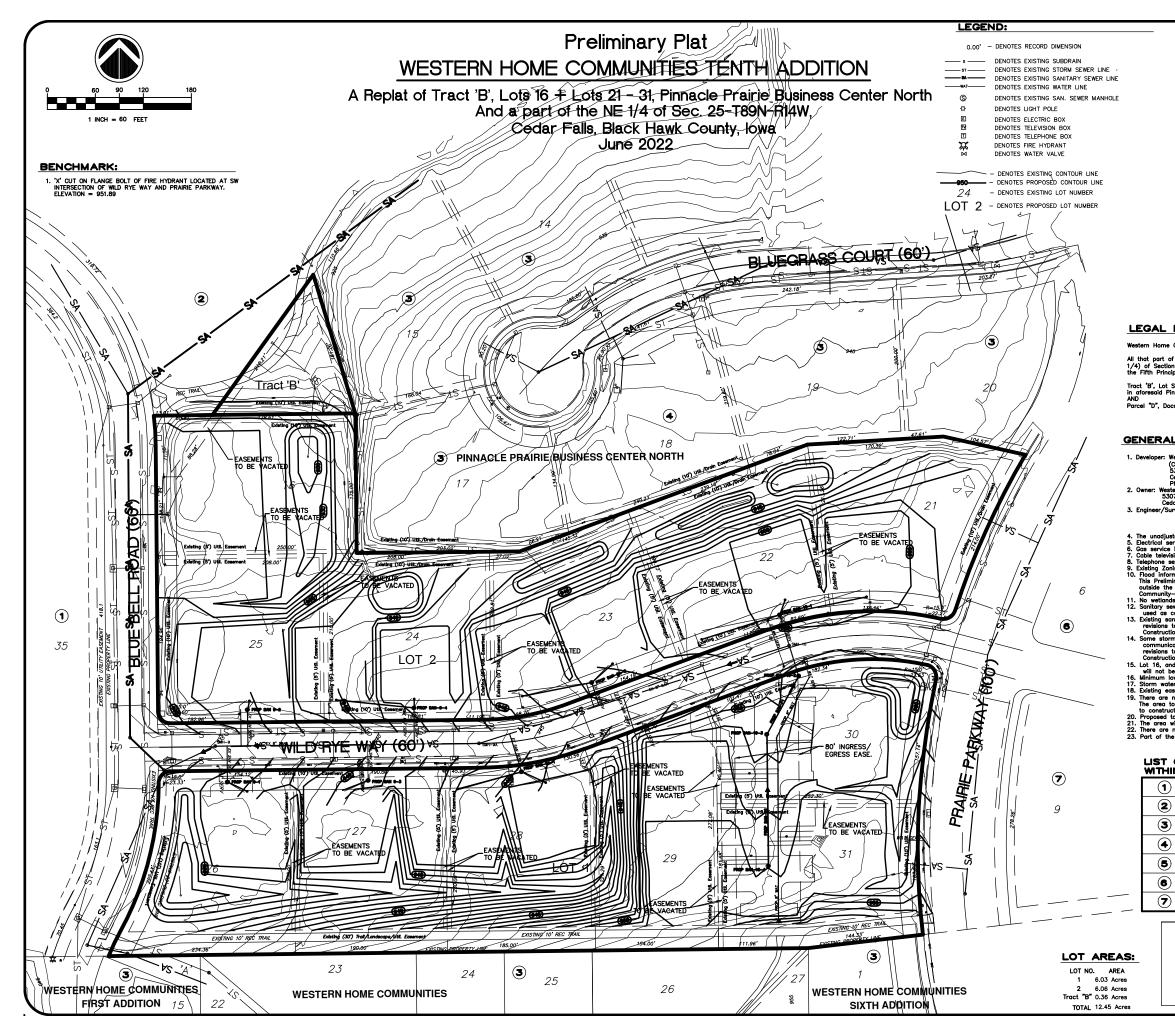
Attachments: Location map Preliminary Plat Final Plat Deed of Dedication 1<sup>st</sup> Revision

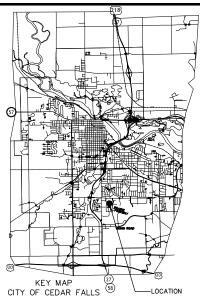
## Cedar Falls Planning & Zoning Commission July 13, 2022





2021 Aerial Image





#### LEGAL DESCRIPTION:

Western Home Communities Tenth Addition

nacle Prairie Business Center North, and that part of the Northeast Quarter (NE enty-five(25), Township Eighty—nine North (189N), Range Fourteen West (R14W), of deridian, Cedar Falls, Black Hawk Courty, Jowa, described as follows:

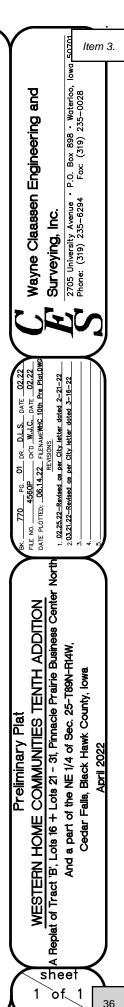
Tract 'B', Lot Sixteen (16), and Lot Twenty-one (21) through to and including Lot Thirty-one (31), all in aforesaid Pinnacle Prairie Business Center North.

AND Parcel "D", Document No. 2007-08747 in the Black Hawk County Recorder's Offic

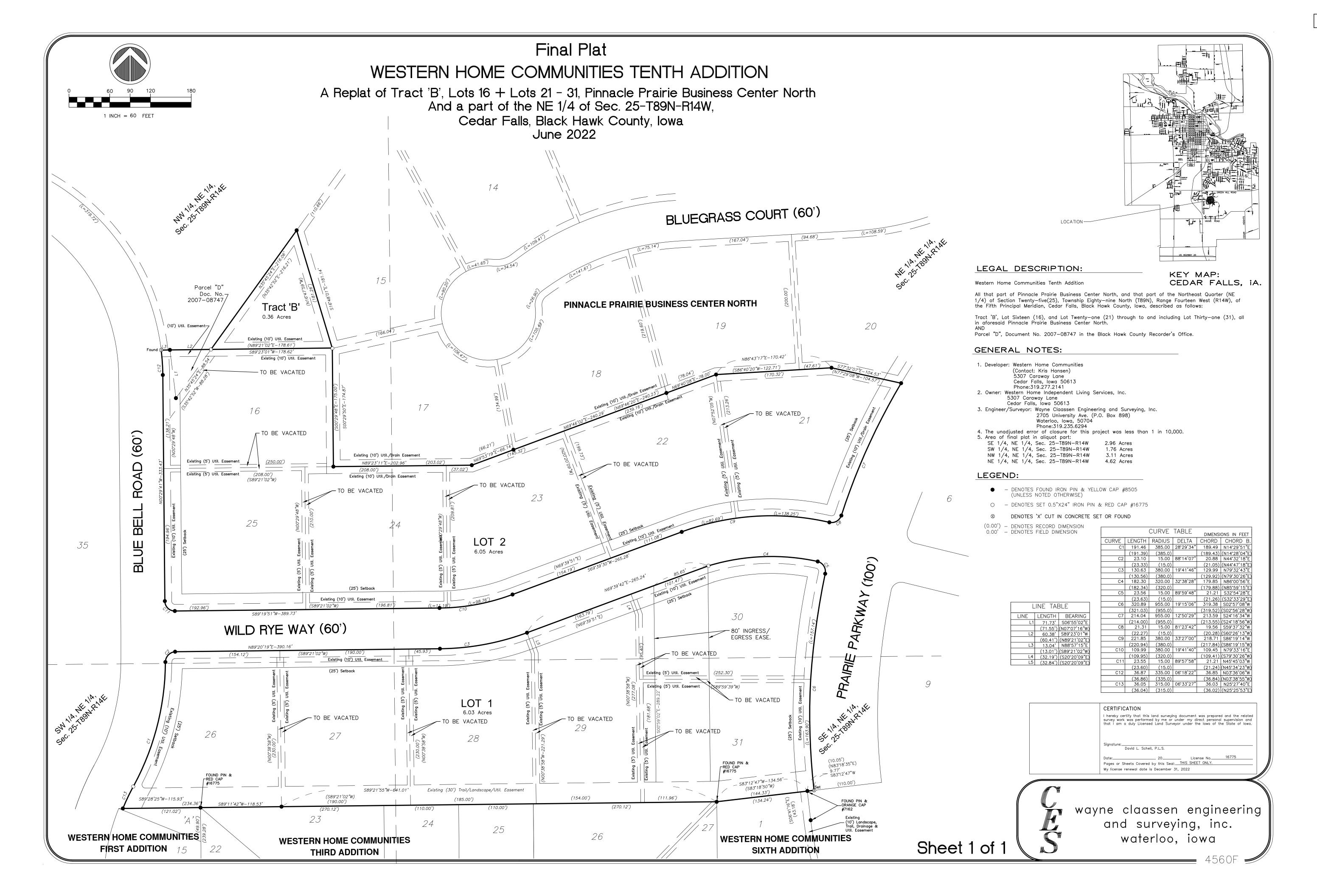
#### GENERAL NOTES:

GENERAL NOTES:
1. Developer: Western Home Communities (Contoct: Kris Homeon) S007 Corrowy Lane Codor Folls, Jowa 50613
2. Owner: Western Home Indpandent Living Services, Inc. 307 Corrowy Lane Cedar Folls, Jowa 50613
3. Engineer/Surveyc: Wyone Classen Engineering and Surveying, Inc. 2705 University Ave. (P.O. Box 898) Waterioo, Jowa, 50704 Phone:319.235.6294
4. The unadjusted error of clasure for this project was less than 1 in 10,000.
5. Electrical service is by Cedar Folls Utilities.
6. Gas service is by Cedar Folls Utilities.
7. Cable talevision service is by Cedar Folls Utilities.
7. Cable talevision service is by Cedar Folls Utilities.
8. Existing Zoning: MU Mixed Use Residential
10. Flood Information of subject property: This Preliminary Plat is located Zone x which is areas determined to be outside the 0.2X annual chance floopholin. Firm Flood insurance Rate Map. Community-Fonel number 1901.502277F, effective date July 18, 2011.
10. Flood Information of subject property:
11. None storm sever service and water service may be ervised. Proposed revisions to be submitted to Cedar Folls Engineering Department with Site Construction Plans.
13. Some storm sever structures, fire hydrants, street lighting, electrical and construction Plans.
14. Some storm sever structures, fire hydrants, street lighting, electrical and construction Plans.
14. Some storm sever structures, fire hydrants, street lighting, electrical and construction Plans.
15. Some storm sever and CPU as explicable.
16. Gas and Lots 21 - 31 will be vocated by this Subivision Plat. Trace 'B' will not be a part of Lot 02.
15. Minimum low opening elevations of each lot will be shown on construction plans.
16. Stating accements blanwill be submitted will be activation plans.
17. Some storm sever and corrow exploration.
18. Evisting accement plan will be submit to construction. 20. Proposed topographic slopes are 0% - 10% and suitable for proposed development. 21. The area will be seeded, sodded and landscaped to protect disturbed areas. 22. There are no environmental issues. 23. Part of the recreational bike trail lies upon Tract 'B'. LIST OF OWNERS LOCATED WITHIN 200 FEET OF PROPERTY COVENANT MEDICAL CET 3421 W. 9th STREET WATERLOO, IOWA 50702 CITY OF CEDAR FALLS 220 CLAY STREET CEDAR FALLS, IOWA 5061 WESTERN HOME INDEPENDENT LIVING SERVICE INC. 3307 CARAWAY LANE (ATTN.: KELLY MEDER CFO) CEDAR FALLS, IOWA 50613 REESE FAMILY PROPERTIES, LLA 1128 LAKE RIDGE DRIVE CEDAR FALLS, IOWA 50613 JAB BLASTS LLC 4612 PRAIRIE PARKWAY CEDAR FALLS, IOWA 5061. C AND T PROPERTIES LLC 2229 GREENWOOD AVE. CEDAR FALLS, IOWA 50613 GREENHILL ESTATES (ATTN.: JESSICA SUK) 3957 75th STREET AURORA, IL. 60504-7914 CERTIFICATION I hereby certify that this land surveying document was prepared and the related survey work was performed by me or under my direct personal supervision and that I am a duly Licensed Land Surveyor under the laws of the State of lowa. David L. Scheil, P.L.S.

Date:\_\_\_\_\_, 20\_\_\_\_ License I Pages or Sheets Covered by this Seal:\_\_<u>This Sheet Onl</u> My license renewal date is December 31, 2022



4560F



Item 3.

37

Preparer: Mark F. Conway c/o Swisher & Cohrt, PLC, Phone P.O. Box 1200, 528 W. 4<sup>th</sup> St., Waterloo, IA 50704 Fax (319) 232-6555 (319) 232-4835

## **DEED OF DEDICATION**

## WESTERN HOME COMMUNITIES TENTH ADDITION CEDAR FALLS, IOWA

## KNOW ALL PERSONS BY THESE PRESENTS:

Return to:

Preparer

That the undersigned, Western Home Services, Inc., and Western Home Independent Living Services, Inc., Iowa nonprofit corporations, being desirous of laying out and platting into lots and tracts the real estate described in the Certificate of Survey prepared by David L. Scheil, a Registered Land Surveyor, dated the 9<sup>th</sup> day of March 2022, attached as Exhibit "A" do by these presents, designate and set apart the real estate described in the plat showing location and numbers and letters of lots and names and locations of streets as a subdivision of the City of Cedar Falls, in Black Hawk County, Iowa, the same to be known hereafter and called Western Home Communities Tenth Addition, Cedar Falls, Iowa, all of which is with the free consent and desire of the undersigned. The owners do hereby grant and convey to the City of Cedar Falls, its successors and assigns and to any private corporation, firm or person furnishing utilities for the transmission and/or distribution of water, sanitary sewer, gas, electricity, communication service or cable television, perpetual easements for the erection, laying, building and maintenance of such services over, across, on and/or under the property as shown on the attached plat.

#### BACKGROUND

1. Western Home Services, Inc., and Western Home Independent Living Services, Inc., Iowa nonprofit corporations (the "Platted Property Owners"), are the owners of that certain real property previously described as Tract 'B', Lot Sixteen (16), and Lot Twenty-one (21) through to and including Lot Thirty-one (31) of Pinnacle Prairie Business Center North, Cedar Falls, Black Hawk County, Iowa.

2. On or about the date hereof, the Platted Property Owners submitted for recording a Final Subdivision Plat for Western Home Communities Tenth Addition, a resubdivision of Tract 'B',

Item 3.

Lot Sixteen (16), and Lot Twenty-one (21) through to and including Lot Thirty-one (31) of Pinnacle Prairie Business Center North.

3. All provisions, obligations, and responsibilities under the "Deed of Dedication of Pinnacle Prairie Business Center North," and associated Maintenance and Repair Agreement (Black Hawk County File # 2018-00011427) shall be recognized as reaffirmed and continuing and shall not be considered amended or rescinded by this DEED OF DEDICATION, unless specifically stated herein.

#### DECLARATION OF EASEMENTS

The Owners hereby grant and convey to the City of Cedar Falls, Iowa, its successors and assigns, and to any private corporation, firm or person furnishing utilities for the transmission and/or distribution of water, sewer, gas, electricity, communication service, or cable television, perpetual non-exclusive easements for the construction, laying, building, and maintenance of said services, including underground facilities and related surface mounted equipment such as meter boxes, junctions and cabinets, for said services, over, under, across, and upon the property in the locations identified as utility easements on the attached Plat, Exhibit "B".

## ADJACENT SUBDIVISIONS AND UNPLATTED PARCELS

The Western Home Communities Tenth Addition is bordered on the south by Western Home Communities First, Third and Sixth Additions; on the west by land owned by the City of Cedar Falls and also by Covenant Medical Center, Inc.; on the north by land owned the City of Cedar Falls and also by MBAK, LLC (dba Kimball & Beecher Dentistry); on the east by MidWestOne Bank, JBA Blasts, LLC (medical offices) and C and T Properties, LLC (Orthodontics Office). Prairie Parkway acts as the east border of the Tenth Addition and separates aforementioned business properties from the Tenth Addition. The west border is known as Blue Bell Lane. The North border is Greenhill Road (on the north side of the properties owned by the City of Cedar Falls and MBAK, LLC). Wild Rye Way provides east-west public street access between Prairie Parkway and Blue Bell Lane.

## COVENANTS AND RESTRICTIONS

The undersigned Platted Property Owners do also covenant and agree for themselves, and their successors and assigns, that each and all of the lots in the subdivision shall be, and the same are hereby made subject to the following restrictions upon their use and occupancy as fully and effectively to all intents and purposes as if the same were set forth and contained in each deed of conveyance or mortgage that the undersigned or its successors in interest may hereafter make for any of the lots, and that such restrictions shall run with the land and with each individual lot thereof for the length of time and in the particulars hereinafter stated, to-wit:

1. All lots and tracts shall be known as and available for such uses as may be permitted under

the zoning regulations of the City of Cedar Falls, in effect at that time, as may be amended from time to time, except as otherwise restricted in this Deed of Dedication.

- 2. Each portion of the property shall be made subject to the covenants, restrictions, easements, obligations, and other provisions of that certain Charter for Pinnacle Prairie Commercial Properties recorded prior to the conveyance of the property (such Charter, as it may be amended from time to time in accordance with its terms, is referred to herein as the "Charter"). The Charter shall be binding upon the owners, lessees, and occupants of each portion of the property made subject to the Charter and any other person or entity holding any interest in such property, as well as their respective guests and invitees. The record owner of each lot or condominium unit within the property subject to the Charter shall, upon acquisition of title to such lot or unit, automatically become a member of a mandatory membership owners association as identified in the Charter (the "Association") and shall remain a member as long as he or she holds title to such property. Membership in the Association shall be appurtenant to and may not be separated from ownership of such lot or condominium unit. The Association shall be organized to perform such obligations and exercise such powers as are assigned and granted to it in the Charter and its articles of incorporation and bylaws, which may include, without limitation, administering and enforcing the Charter, the design guidelines adopted pursuant thereto, and such reasonable rules as the Association may adopt consistent with the Charter, and maintenance of common areas and other property as authorized in the Charter and supplements thereto. Each record owner shall have such voting rights in the Association and such liability for a share of the common expenses of the Association as described in the Charter and the by-laws of the Association. The financial obligations of each record owner to the Association shall be a personal obligation of such owner and shall be secured by a lien in favor of the Association against the owner's property under the Charter.
- 3. Development of this property will be in accordance with Design Guidelines for Pinnacle Prairie which have been established by the owner and developer. These Guidelines shall further govern the development, construction and usage of the lots and tracts in this subdivision, including, but not limited to design, material, signage, landscaping, plantings, parking, lighting and buildings. Said Guidelines may be amended or altered by the Design Committee as the Committee deems necessary.
- 4. A Design Committee shall be established to maintain the standards established in the Pinnacle Prairie Design Guidelines, The Committee shall provide information and assistance to purchasers of lots in the Design Review Process established by the Committee. Approval of the Committee shall be required as to all construction including but not limited to design, materials, signage, landscaping, plantings, parking, lighting, and buildings. Design requirements shall be a condition prerequisite to construction and these requirements, once established, shall continue to be binding on purchasers of lots in this subdivision, their transferees, successors, grantees, heirs and assigns.
- 5. If any parties or their transferees, successors, grantees, heirs or assigns shall violate or attempt to violate any of the restrictions, covenants or requirements herein, it shall be lawful for any person, party or entity owning property in this subdivision to prosecute any proceedings at law of in equity against any party or parties violating or attempting to violate any such covenants, restrictions, or requirement for the purpose of preventing such acts, or to recover damages for such violations, or both, and for costs and reasonable

attorney fees to be determined by the Court and not by statute.

- 6. Structures are restricted to those allowed in Mixed Use Residential Zoning Districts and as may be permitted under the applicable zoning regulations of the City of Cedar Falls, as may be amended from time to time, and also as otherwise restricted in this Deed of Dedication.
- 7. All buildings to be erected on any lot shall be constructed within building lines as indicated on the plat, and within City of Cedar Falls building and zoning ordinances.
- 8. No trailer, basement, tent, shack, garage, barn or other outbuilding in the tract shall not at any time be used as a residence temporarily or permanently nor shall any residence of a temporary character be permitted.
- 9. The titleholder of each lot and tract, vacant or improved, shall keep the same free of weeds and debris.
- 10. No obnoxious or offensive trade shall be carried on upon any lot or tract, nor shall anything be done thereon which may be or become an annoyance or nuisance to the neighborhood.
- 11. All subsequent owners of lots in the subdivision shall be obligated to meet any requirements imposed by the Commissioners of the Black Hawk County Conservation District or any other governmental agency, by the authority of Chapter 467A, Code of Iowa, as amended, pertaining to soil erosion control plans for certain land disturbing activities. This covenant shall be perpetual and shall run with the land.
- 12. No grading or other construction shall be performed on any lot in the subdivision that blocks the flow of surface drainage water.
- 13. Mailboxes shall be clustered in a common neighborhood monument-type mailboxes arrangement as required by the United States Postal Department.
- 14. Any and all drainage easements shall be required to follow the "Stormwater Management Plan" on record with the City of Cedar Falls Engineer's Office. No building structures, fence structures, landscaping structures, private gardens or any other possible obstruction shall be built in and over such drainage easements. All lot owners and/or contractors working on such lots will be responsible to maintain such easements and keep the same free and clear of any physical obstruction(s) thus allowing the conveyance of overland storm water runoff as intended per the City's Stormwater Management Plan.
- 15. The Developer shall perform the construction duties necessary to establish the common area, green spaces, entrance, detention pond(s) and surrounding access areas. The Developer shall initially maintain the common area, green spaces, entrance detention pond(s) and surrounding access of the development (whether located in such subdivision or serving such subdivision but located outside thereof). Such ownership and maintenance shall include, without limitation, common neighborhood monument-type mailboxes, mowing, watering, including upkeep of any underground sprinkler systems, snow removal of common areas, maintenance of any detention pond(s) and/or water retention/detention area(s), and comply with all water quality issues set forth by the City of Cedar Falls in the Maintenance and Repair Agreement for the Western Home Communities Tenth Addition.
- 16. The subdivision is located in the Business Center North Service Area of the Charter for Pinnacle Prairie Commercial Properties as shown on Exhibit "C". Responsibility for

maintenance costs within this service area has been previously acknowledged by the City in its approval of the Western Home Communities Sixth-Ninth Additions. Responsibility for maintaining drainage and detention basins within this service area is detailed on Exhibit "D", the same also previously acknowledged by the City in its approval of the Western Home Communities Sixth-Ninth Additions.

- 17. No dwelling or building on any lot in the subdivision shall be occupied until the exterior is completed and finished, the interior is substantially completed and finished, and the City of Cedar Falls, Iowa, issues an occupancy permit. All construction and landscaping shall be completed within 12 months of issuance of building permits by the City of Cedar Falls.
- 18. No old or used buildings shall be moved upon any of the lots in the subdivision for any purpose and all buildings on any lot in the subdivision shall be kept in a reasonable state of repair and upkeep,
- 19. Inoperable cars, trucks, or other vehicles or equipment shall not be parked or stored on any street or driveway in the subdivision or kept upon any lot unless the same are entirely enclosed in a permanent structure.
- 20. Commercial and recreational equipment and vehicles of any type, whether camping, boat, utility, trailers of any type, snowmobile, tractors of any type, or otherwise, shall not be parked on driveways in the subdivision or kept upon any residentially zoned lot unless the same be entirely enclosed in a permanent structure, or unless said vehicle as hereinabove described is owned by a guest or invitee of the owner of said lot, in which case, such exception shall not continue for more than thirty (30) days.
- 21. No bus, semi-tractor, trailer, or truck of any kind, except what is commonly described as a "pickup truck", shall be kept or parked on any residential lot or street in the subdivision, provided, however, that this prohibition shall not apply to such vehicles driven in the subdivision in pursuit of and conducting their usual business.
- 22. No concrete block, hollow tile construction, modular or pre-built home, earth home, or geodesic dome building is to be erected on any lot in the residentially zoned area.
- 23. No trees or shrubs shall be planted by any lot owner within the street right-of-way.
- 24. Any footing drain tiles, roof-leaders, and sump pump systems installed in conjunction with the construction of a residence shall be expelled into the front, rear, or side yard or longitudinal sub-drains in the street, and shall not be expelled into any sanitary sewer system or directly onto the street.
- 25. No radio station or short-wave operators shall construct reception or transmission towers on a lot, nor operate or conduct transmissions from any lot, which shall cause interference to audio or video reception upon any other lot. A satellite dish may be attached to a dwelling on any lot, provided that it shall be attached to the rear of any dwelling and no closer to the side lot lines than such dwelling.
- 26. No horses, poultry, rabbits or livestock of any variety shall be kept or raised, nor shall any outdoor kennels housing more than two dogs be maintained on any lot in the subdivision.
- 27. All of the provisions hereof shall be enforceable by appropriate legal proceedings by any present or future owner of the legal or equitable title to any lot in said subdivision.

Invalidation of any one or more of the within restrictions by judgment or decree of court shall not be regarded as affecting the validity of any of the other provisions hereof, nor shall any judicial determination with respect to any of the restrictive provisions hereof be regarded as affecting the validity or sufficiency of this instrument as a deed of dedication of said plat.

28. The undersigned and all persons and corporations hereafter acquiring any right, title, or interest in any of the lots in said subdivision shall be taken and held to have agreed and covenanted with the owners of all other lots in this subdivision and with the respective successors and assigns of all of the rest of such other lots to conform to and observe all of the foregoing covenants, restrictions and stipulations as to the construction of building thereon for a period of 21 years from the date of filing of said plat, and this Deed of Dedication for record, unless by vote of a majority of the then owners of the lots, it is agreed to change the said covenants in full or in part. Within the period of 21 years and in accordance with Iowa Code Sections 614.24 and 614.25 or their successor provisions, these covenants, restrictions and stipulations may be extended for an additional 21 years upon compliance with Sections 614.24 and 614.25 of the Code of Iowa. In the event an extension of the covenants, restrictions and stipulations is not filed within the period of 21 years or successive 21-year periods, then the covenants, restrictions and stipulations contained herein shall terminate at the end of the existing period of 21 years.

## DEDICATION AND CONSTRUCTION OF STREETS, SEWERS, UTILITIES AND OTHER IMPROVEMENTS

The undersigned agrees:

- A. That sanitary sewer, together with all necessary manholes and sewer service lines to all lots in the plat will be provided.
- B. That storm sewer will be provided as required by the City Engineer of the City of Cedar Falls.
- C. That utilities, as required by the Subdivision Ordinance of the City of Cedar Falls, Iowa, shall be installed.
- D. That City water and municipal fire hydrants will be provided as required by the City of Cedar Falls, Iowa.
- E. That the streets described on the attached Plat are hereby dedicated to the City of Cedar Falls, Iowa, and set apart for public use for street purposes.
- F. That the recreational trails described on the attached Plat are hereby dedicated to the City of Cedar Falls, Iowa, and set apart for public use for recreational purposes.
- G. That permanent easements will be provided for turn-arounds at the end of any streets described on the attached Plat, Exhibit "B".
- H. That off-site easements will be provided for storm sewers and sanitary sewers.
- I. That reciprocal easements will be provided on and across Lots 1-2 to permit access and parking over the driveways, accessways and parking lots on the west and east sides of each building.
- J. That a 4-foot wide portland cement concrete sidewalk, 4 inches thick, and a

concrete surface or hard surface entrance and parking area will be installed during or immediately after the construction of a building on any particular lot, and that the sidewalk will be constructed across the full width of the lot and on corner lots; also, across the parking and full length of the lot. The above notwithstanding, sidewalks and recreational trails shall be installed as buildings are constructed on all lots and tracts, or within 5 years from the date of the acceptance of the final plat, whichever comes first.

- K. That ADA ramps will be provided as required by law.
- L. That the work and improvements called for herein shall be in accordance with the construction plans and specifications approved by the City of Cedar Falls, Iowa, and performed under the supervision of the Engineer hired by the owners, with review of such Engineer's certified completion statement by the City Engineer. If the undersigned, it grantees and assigns fail to complete the work and improvements called for herein within one year from the date of the acceptance of said final plat by the City of Cedar Falls, Iowa, the City may then make the improvements and assess the costs of the same to the respective lots. The owners, for themselves, their successors, grantees and assigns, waive all statutory requirements of notice of time and place of hearing and waive statutory protections and limitations as to cost and assess the total costs thereof against the lot.
- M. That the City may perform the work, levy the cost thereof as assessments, and the undersigned agree that said assessments so levied shall be a lien on the respective lots with the same force and effect as though all legal provisions pertaining to the levy of such special assessments have been observed, and further authorize the City Clerk to certify such assessments to the County Auditor as assessments to be paid in installments as provided by law.

Executed this \_\_\_\_\_ day of \_\_\_\_\_ 2022.

WESTERN HOME SERVICES, INC. INDEPENDENT

WESTERN HOME

LIVING SERVICES, INC.

By: \_\_\_\_\_\_

By:\_\_\_\_\_

Name: Kris W. Hansen Title: Chief Executive Officer Name: Kris W. Hansen Title: Chief Executive Officer

## STATE OF IOWA, COUNTY OF BLACK HAWK) ss:

On this \_\_\_\_\_\_ day of \_\_\_\_\_\_ 2022, before me, a Notary Public in and for the State of Iowa, personally appeared Kris W. Hansen, to me personally known who, being by me duly sworn, did say that he is the Chief Executive Officer of Western Home Services, Inc., and also Western Home Independent Living Services, Inc., the corporations executing the within and foregoing instrument; that no seal has been procured by either corporation; that this instrument was signed on behalf of each corporation by authority of its Board of Directors; and that Kris W. Hansen, as Chief Executive Officer, acknowledged the execution of this instrument to be the voluntary act and deed of the corporations, by them and by him voluntarily executed.

Notary Public in such County and State

## Exhibit "A"

Page 1 of 1

WAYNE CLAASSEN ENGINEERING AND SURVEYING, INC. P. O. BOX 898 WATERLOO, IOWA 50704-0898

PHONE: (VOICE) 319-235-6294 (FAX) 319-235-0028

#### CERTIFICATE OF SURVEY

I, David L. Scheil, Licensed Land Surveyor, do hereby certify that I have made a survey of what is to be known as WESTERN HOME COMMUNITIES TENTH ADDITION, Cedar Falls, Black Hawk County, Iowa, which is located on and embraces the following described premises, to-wit:

#### DESCRIPTION

All that part of Pinnacle Prairie Business Center North, and that part of the Northeast Quarter (NE 1/4) of Section Twenty-five (25), Township Eighty-nine North (T89N), Range Fourteen West (R14W), of the Fifth Principal Meridian, Cedar Falls, Black Hawk County, Iowa, described as follows:

Tract 'B', Lot Sixteen (16), and Lot Twenty-one (21) through to and including Lot Thirty-one (31), all in aforesaid Pinnacle Prairie Business Center North. AND

Parcel "D", Document No. 2007-08747 in the Black Hawk County Recorder's Office.

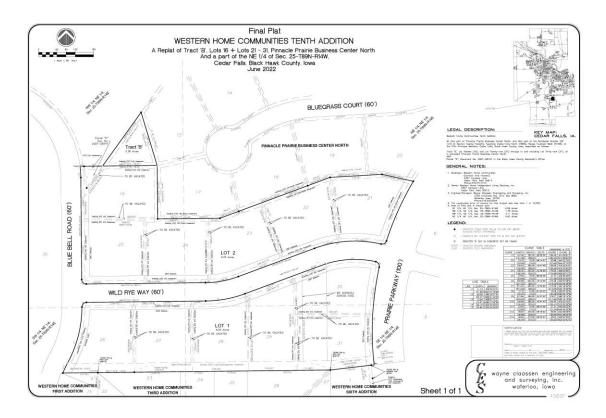
I further certify that the accompanying plat is a true representation of such survey and is made in accordance with my field notes thereof; that the location of streets, avenues and lots and their representative names, numbers, widths, courses and dimensions are to be as shown on the accompanying plat; that said survey and plat contain and show any excesses and/or deficiencies from former surveys, and that iron stakes are set at all lot corners by one year from this date.

WITNESS my hand and seal at Waterloo, Iowa, this \_\_\_\_\_ day of \_\_\_\_\_\_,
2022.

David L. Scheil L.S. No. 16775 State of Iowa

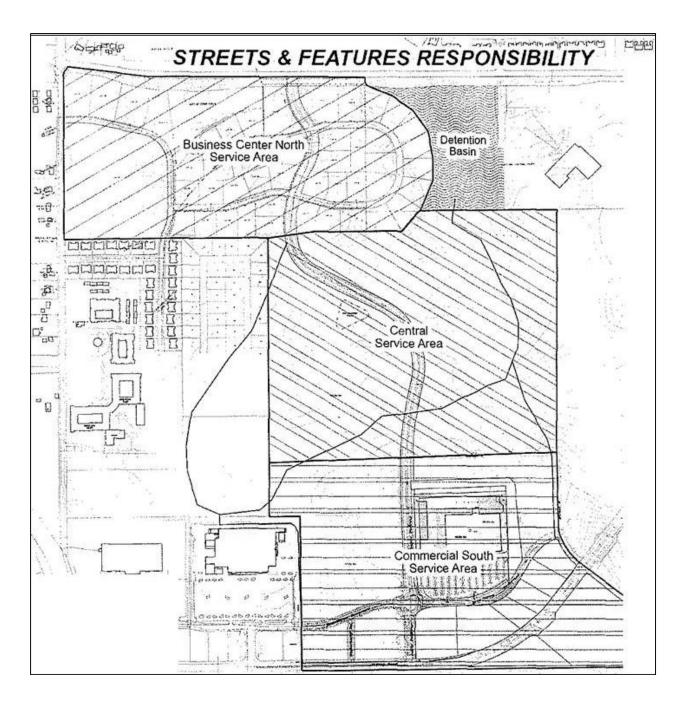
Pages of sheets covered by this Seal 1

# Exhibit 'B'



Item 3.

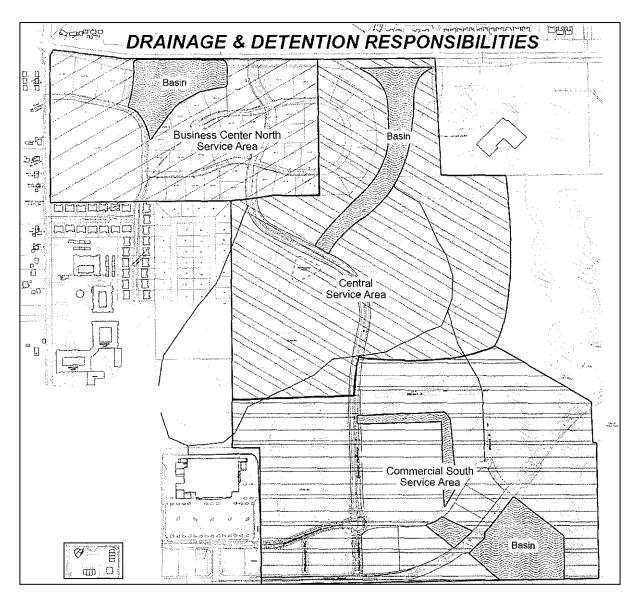
Exhibit "C"



Costs for maintaining boulevard medians, common areas not related to drainage (such as entry features, landscaping, signage), trails, sidewalks, and so on within each service area are allocated to owners

within each of the service areas, with one exception: 40% of the cost of maintaining the fountain, entry landscaping and monument sign at Greenhill Road is allocated to the landowners in the Central Service Area with frontage along Prairie Parkway.

Exhibit "D"



Costs for maintaining drainage ways and detention basins within each service area are allocated to owners within those service areas.